# Alaska Enhanced Smoke Management Plan for Planned Fire

Appendices

June 3, 2015

#### Prepared by:

Department of Environmental Conservation Division of Air Quality with the Air Quality & Smoke Management Committee for the Alaska Wildland Fire Coordinating Group

#### ALASKA ENHANCED SMOKE MANAGEMENT PLAN

#### **List of Appendices**

| A. | Alaska Wildfire Coordinating Group (AWFCG) Membership List | 3  |
|----|--|----|
| B. | DEC Open Burning Policy and Guidelines                     | 8  |
| C. | DEC Open Burning Approval Applications                     | 24 |
|    | Example DEC Resource Management Burn Application           | 25 |
|    | Example DEC Land Clearing Burn Application                 | 33 |
|    | Example DEC Open Burn Approval                             | 41 |
| D. | Estimating Emissions from Prescribed Fire                  | 45 |
|    | Models   | 47 |
|    | Emission Calculations                                      | 48 |
|    | Emission Reduction Techniques                              | 49 |
| E. | Smoke Management Contingency Plan                          | 50 |
| F. | Alternatives to Burning                                    | 52 |
| G. | Air Quality Monitors                                       | 54 |
| H. | Maps   | 57 |
|    | Fire Weather Monitoring Stations                           | 58 |
|    | Fairbanks PM <sub>2.5</sub> Nonattainment Area             | 59 |
|    | Alaska's Class I Areas                                     | 60 |
| I. | Example Air Quality Advisory                               | 61 |
|    | Criteria to issue an Air Quality Alert                     | 64 |
| T  | Dafarangas   | 66 |

# Appendix A

Alaska Wildfire Coordinating Group (AWFCG) Membership List

#### **Agency Representative**

Sue Rodman, Chair

**Program Coordinator** 

State of Alaska

**Department of Fish & Game** 

Division of Wildlife Conservation

333 Raspberry Road

Anchorage, Alaska 99518

Phone: (907) 267-2274

Fax: (907) 267-2464

sue.rodman@alaska.gov

#### **Tom Hudson Vice-Chair**

Chugach FMO

**US Department of Agriculture** 

**Forest Service-Chugach National Forest** 

161 E 1st. Ave Door 8

Anchorage, Alaska 99501

Phone: (907) 743-9435 Fax: (907) 743-9479

thudson@fs.fed.us

#### Dean Brown

**Deputy Director** 

State of Alaska

**Department of Natural Resources** 

**Division of Forestry** 

550 W. 7th Avenue, Suite 1450

Anchorage, Alaska 99501-3566

Phone: (907) 269-8476 Fax: (907) 269-8931

dean.brown@alaska.gov

#### **Agency Alternate**

#### Tom Paragi

**Intensive Management Coordinator** 

State of Alaska

**Department of Fish & Game** 

Division of Wildlife Conservation

1300 College Road

Fairbanks, Alaska 99701

Phone: (907) 459-7327

Fax: (907) 459-7332 or 7337

tom.paragi@alaska.gov

#### **Tristan Fluharty**

**Tongass National Forest FMO** 

**Tongass National Forest** 

648 Mission St.

Ketchikan, AK 99901

Phone: (907) 228-6223

tfluharty@fs.fed.us

#### Tom Kurth

Chief of Fire & Aviation

State of Alaska

**Department of Natural Resources** 

**Division of Forestry** 

3700 Airport Way

Fairbanks, Alaska 99709

Phone: (907) 451-2675

Fax: (907) 451-2690

tom.kurth@alaska.gov

#### **Charlie Sink**

Director Enterprise and Trust Services

#### Chugachmiut

1840 Bragaw Street, Suite 110 Anchorage, Alaska 99508-3463

Phone: (907) 562-4155 Fax: (907) 563-2891 charlie@chugachmiut.org

# John W See

Forester

#### **Anchorage Fire Department**

Wildfire Mitigation Office PO Box 196650 Anchorage, Alaska 99519-6650

Phone: (907) 267-4902 Fax: (907) 249-7519 seejw@muni.org

#### **Kristine Kosnik**

Alaska Region GIS Specialist

#### US Department of the Interior Bureau of Indian Affairs

Branch of Natural Resources and Fire Management PO Box 21647 Juneau, AK 99802-1647 Phone (907) 586-7149

Fax: (907) 586-7120

#### Mike Burley

Forest Specialist/Wildland Fire Protection

Association of Village Council Presidents

PO Box 219

Bethel, Alaska 99559 Phone: (907) 543-7364

Fax: (907) 543-5702

#### Nathan Lojewski

Forestry Manager

#### Chugachmiut

1840 Bragaw Street, Suite 110 Anchorage, Alaska 99508-3439

Phone: (907) 562-4155

lojewskin@chugachmiut.org

#### mburley@avcp.org

#### **Kent Slaughter**

Manager

US Department of the Interior

#### Bureau of Land Management Alaska Fire Service

PO Box 35005

Ft Wainwright, Alaska 99703-0005

Phone: (907) 356-5505 Fax: (907) 356-5517 kslaught@blm.gov

#### **Doug Alexander**

Regional Fire Management Coordinator **US Fish & Wildlife Service R7** 

1011 E. Tudor Road, MS238 Anchorage, Alaska 99503 Phone: (907) 786-3497

Fax: (907) 786-3905 doug\_alexander@fws.gov

#### Clinton Northway,

Fire Management Specialist

#### **Tanana Chiefs Conference**

122 First Avenue, Suite 600 Fairbanks, Alaska 99701

Phone: (907) 452-8251 ext. 3379

Fax: (907) 459-3852

clinton.northway@tananachiefs.org

#### **Dan Warthin**

Regional Fire Management Officer **US Department of the Interior** 

#### **National Park Service**

Alaska Regional Office 240 West 5th Ave Anchorage, Alaska 99501

Phone: (907) 644-3409 Dan\_Warthin@nps.gov

#### **Tami Defries**

Associate Manager
US Department of the Interior
Bureau of Land Management
Alaska Fire Service

PO Box 35005

Ft Wainwright, Alaska 99703-0005

Phone: (907) 356-5506

#### tdefries@blm.gov

#### **Brad Reed**

Regional Fire Management Specialist **US Fish and Wildlife Service R7** 

1011 E. Tudor Road, MS 238 Anchorage, Alaska 99503 Phone: (907) 786-3985

Fax: (907 ) 786-3905 brad reed@fws.gov

#### Will Putman

**Forestry Director** 

#### **Tanana Chiefs Conference**

122 First Avenue, Suite 600 Fairbanks, Alaska 99701

Phone: (907) 452-8251 ext. 3373

Fax: (907) 459-3852

wputman@tananachiefs.org

#### **Brian Sorbel**

Regional Fire GIS Specialist

US Department of the Interior

**National Park Service** 

Alaska Regional Office 240 West 5th Ave

Anchorage, Alaska 99501

Phone: (907) 644-3413

brian\_sorbel@nps.gov

#### **Karin Landsberg**

Non-Point Section Manager

State of Alaska

#### Department of Environmental

**Conservation** 

Air Non-Point & Mobile Sources Program

619 E. Ship Creek, Ste 249 Anchorage, AK 99501

Phone: (907) 269-4913 Fax: (907) 269-7508

karin.landsberg@alaska.gov

#### AWFCG Recorder RaDonna Turner

SOA, DNR, Division of Forestry

101 Airport Road

Palmer, Alaska 99645

Phone: (907) 761-6210

Fax: (907) 761-6213

radonna.turner@alaska.gov

#### **Cindy Heil**

**Non-Point Section Manager** 

State of Alaska

#### **Department of Environmental**

**Conservation** 

Air Non-Point & Mobile Sources Program

619 E. Ship Creek, Ste 249

Anchorage, AK 99501

Phone: (907) 269-7579 Fax: (907) 269-7508

cindy.heil@alaska.gov

#### **NMAC Liaison**

John Segar

Chief, Branch of Fire Management

**US Fish & Wildlife Service** 

**National Interagency Fire Center** 

3833 South Development Avenue

Boise, Idaho 83705

john\_segar@fws.gov

#### Pacific Northwest and Alaska Regions David Summer

Director for Fire, Fuels and Aviation

Management

Phone: (503) 808-2143 Cell: (503) 703-4334

dsummer@fs.fed.us

# **Appendix B**

**DEC Open Burning Policy and Guidelines** 

# OPEN BURNING POLICY & GUIDELINES

18 AAC 50 as amended through May 5, 2015

# State of Alaska Department of Environmental Conservation Division of Air Quality Air Permits Program



"A successful burn is one in which no complaints are received by the Department."

#### For Open Burning Questions, Contact (updated June 2014):

| Person             | Area  | Phone          | E-mail                     |
|--------------------|---|----------------|----------------------------|
| Andrew<br>Mohrmann | South Central and SW Alaska Open Burn Approvals and Complaints  | (907) 269-4718 | andrew.mohrmann@alaska.gov |
| Adam<br>Reed       | SE Alaska Open Burn<br>Approvals and Complaints                 | (907) 465-5127 | adam.reed@alaska.gov       |
| Steven<br>Hoke     | Interior and Northern Alaska Open Burn Approvals and Complaints | (907) 451-2132 | steven.hoke@alaska.gov     |

#### POLICY AND GUIDELINES

The State of Alaska has two basic concerns with open burning: 1) that it does not spread and become a wildfire, and 2) that it does not cause air pollution that creates a health hazard or a public nuisance. The Department of Natural Resources (DNR) is responsible for regulations and permits to address the first concern (fire safety). The Department of Environmental Conservation (DEC) is responsible for regulations and permits to address the second concern (environmental protection).

It is the policy of the DEC to eliminate, minimize, or control open burning and to encourage other methods of disposal where possible. When open burning is permitted by the DEC, the permittee must provide for the most efficient combustion possible for the material to be burned. The DEC supports the maximum recycling and utilization of wood and forest products to reduce the volume of material requiring burning.

All open burning in the state, whether requiring written approval from DEC or not, must be done in a way that maintains maximum combustion efficiency throughout the burning period.

The Enhanced Smoke Management Plan (ESMP) establishes the procedures for resource management and land clearing burns in the state and is a part of the state's Regional Haze State Implementation Plan.

#### 18 AAC 50.110. AIR POLLUTION PROHIBITED.

A person may not cause or permit any emission that is injurious to human health or welfare, animal or plant life, or property, or that would unreasonably interfere with the enjoyment of life or property.

#### 18 AC 50.065. OPEN BURNING.

- (a) Except when conducting open burning under (g), (h), or (i) of this section, a person conducting open burning shall comply with the limitations of (b) (f) of this section and shall ensure that
  - (1) the material is dried or kept covered to the greatest extent possible prior to burning
  - (2) before igniting the burn, noncombustibles are separated;
  - (3) natural or artificially induced draft is present;
  - (4) to the greatest extent practicable, combustibles are separated from grass or peat layer;
  - (5) combustibles are not allowed to smolder (burn and smoke without flame).
- (b) **Black Smoke Prohibited**. Except for firefighter training conducted under (h) or (i) of this section, open burning of asphalt products, rubber products, plastics, tars, oils, oily wastes, contaminated oil cleanup materials, or other materials in a way that gives off black smoke is prohibited without written department approval. Department approval of open burning as an oil spill response countermeasure is subject to the DEC's *In Situ Burning Guidelines*

*for Alaska*, adopted by reference in 18 AAC 50.035. Open burning approved under this section is subject to the following limitations:

- (1) opening burning of liquid hydrocarbons produced during oil or gas well flow tests may occur only when there are no practical means available to recycle, reuse, or dispose of the fluids in a more environmentally acceptable manner;
- (2) the person who conducts open burning shall establish reasonable procedures to minimize adverse environmental effects and limit the amount of smoke generated; and
- (3) the department will, in its discretion, as a condition of approval issued under this subsection, require public notice as described in (j) of this section.
- (c) Toxic and Acid Gases and Particulate Matter Prohibited. Open burning or incineration of pesticides, halogenated organic compounds, cyanic compounds, or polyurethane products in a way that gives off toxic or acidic gases or particulate matter is prohibited.
- (d) Adverse Effects Prohibited. Open burning of putrescible garbage, animal carcasses, or petroleum-based materials, including materials contaminated with petroleum or petroleum derivatives, is prohibited if it causes odor or black smoke that has an adverse effect on nearby persons or property.
- (e) **Air Quality Advisory**. Open burning is prohibited in an area if the DEC declares an air quality advisory under 18 AAC 50.245, stating that burning is not permitted in that area for that day. This advisory will be based on a determination that there is or is likely to be inadequate air ventilation to maintain the standards set by 18 AAC 50.010. The DEC will make reasonable efforts to ensure that the advisory is broadcast on local radio or television.
- (f) **Wood Smoke Control Areas**. Open burning is prohibited between November 1 and March 31 in a wood smoke control area identified in 18 AAC 50.025(b).
- (g) **Controlled Burning**. Controlled burning to manage forest land, vegetative cover, fisheries, or wildlife habitat, other than burning to combat a natural wildfire, requires written DEC approval if the area to be burned exceeds 40 acres yearly. The DEC will, in its discretion, require public notice as described in (j) of this section.
- (h) **Firefighter Training: Structures**. A fire service may open burn structures for firefighter training without ensuring maximum combustion efficiency under the following circumstances:
  - (1) before igniting the structure, the fire service shall
    - (A) obtain DEC approval for the location of the proposed firefighter training; approval will be based on whether the proposed open burning is likely to adversely affect public health in the neighborhood of the structure;
    - (B) visually identify materials in the structure that might contain asbestos, test those materials for asbestos, and remove all materials that contain

#### asbestos:

- (C) ensure that the structure does not contain
  - (i) putrescible garbage;
  - (ii) electrical batteries;
  - (iii) stored chemicals such as fertilizers, pesticides, paints, glues, sealers, tars, solvents, household cleaners, or photographic reagents;
  - (iv) stored linoleum, plastics, rubber, tires, or insulated wire;
  - (v) hazardous waste;
  - (vi) lead piping;
  - (vii) plastic piping with an outside diameter of four inches or more; or
  - (viii) urethane or another plastic foam insulation;
- (D) provide public notice consistent with (j) of this section; and
- (E) ensure that a fire-service representative is on-site before igniting the structure;
- (2) the fire service shall ignite and conduct training on only one main structure and any number of associated smaller structures at a time; examples of associated smaller structures are garages, sheds, and other outbuildings; and
- (3) the fire service shall respond to complaints in accordance with (k) of this section.
- (i) **Firefighter Training: Fuel Burning.** Unless a greater quantity is approved by the DEC, a fire service may open burn up to 250 gallons of uncontaminated fuel daily and up to 600 gallons yearly for firefighter training without ensuring maximum combustion efficiency. To conduct this training without prior written DEC approval, the fire service shall
  - (1) provide public notice consistent with (j) of this section before burning more than 20 gallons of uncontaminated fuel, unless waived in writing by the DEC; and
  - (2) respond to complaints in accordance with (k) of this section.
- (j) **Public Notice**. A person required to provide public notice of open burning shall issue the notice through local news media or by other appropriate means if the area of the open burning does not have local news media. The public notice must be issued as directed by the DEC and must
  - (1) state the name of the person conducting the burn;
  - (2) provide a list of material to be burned;
  - (3) provide a telephone number to contact the person conducting the burn before and during the burn;
  - (4) for a surprise fire drill, state
    - (A) the address or location of the training; and
    - (B) the beginning and ending dates of the period during which a surprise fire drill may be conducted may not exceed 30 days; and

- (5) for open burning other than a surprise fire drill, the notice must also state the expected time, date, and location of the open burning.
- (k) **Complaints**. A person required to provide public notice of open burning shall:
  - (1) make a reasonable effort to respond to complaints received about the burn;
  - (2) keep a record for at least 30 days of all complaints received about the burn, including:
    - (A) the name, address, and telephone number of each person who complained;
    - (B) a short summary of each complaint; and
    - (C) any action the person conducting the open burning took to respond to each complaint; and
  - (3) upon request, provide the DEC with a copy of the records kept under (2) of this subsection. (Eff. 1/18/97, Register 141)

**Authority:** AS 46.03.020, AS 46.03.710, AS 46.14.010, AS 46.14.020, AS 46.14.030, Sec. 30, ch. 74, SLA 1993

#### **AS 46.14.990 DEFINITION.**

(2) "ambient air" has the meaning given in 40 CFR 50.1, which means that portion of the atmosphere, external to buildings, to which the general public has access.

#### 18 AAC 50.990 DEFINITIONS.

- (14) "black smoke" means smoke having the color of emissions produced by the incomplete combustion of toluene in the double wall combustion chamber of a smoke generator.
- (40) "fire service" means a fire Department registered with the state fire Marshall under 13 AAC 52.030, an organized fire brigade established under 8 AAC 61.010, Subchapter 01.1302(a)(1), and a wildland fire suppression organization within the Alaska Department of Natural Resources, Division of Forestry, the United States Forest Service, or the United States Bureau of Land Management/Alaska Fire Service.
- (47) "impairment of visibility" means a humanly perceptible change in visibility such as visual range, contrast, or coloration, from that which would exist under natural conditions.
- (62) "open burning" means the burning of a material that results in the products of combustion being emitted directly into the ambient air without passing through a contaminant outlet.
- (64) "organic vapors" means any organic compound or mixture of compounds evaporated from volatile liquid or any organic compound or mixture of compounds in aerosols formed from volatile liquid.
  - (74) "practical means available" means, when approving the open burning of liquid

hydrocarbons produced during oil or gas well testing, that all alternative disposal methods will have been analyzed and, where an environmentally acceptable procedure exists, it will be required.

- (75) "putrescible garbage" means material capable of being decomposed with sufficient rapidity to cause nuisance or obnoxious odors.
  - (78) "reduction in visibility" means the obscuring of an observer's vision.
  - (81) "responsible official" means:
  - (A) for a corporation, a president, secretary, treasurer, or vice-president of the corporation in charge of the principal business function, or any other person who performs similar policy or decision making functions for the corporation, or a duly authorized representative of that person if the representative is responsible for the overall operation of one or more manufacturing, production, or operation facilities applying for or subject to a permit under AS 46.14 or this chapter, and
    - (i) the facilities employ more than 250 persons or have gross annual sales or expenditures exceeding \$35 million in second quarter 1980 dollars; or
    - (ii) the delegation of authority to the representative is approved in advance by DEC;
  - (B) for a partnership or sole proprietorship, a general partner or the proprietor, respectively; and
  - (C) for a public agency, a principal executive officer or ranking elected official; for the purposes of this chapter, a principal executive officer of a federal agency includes the chief executive officer with responsibility for the overall operations of a principal geographic unit in this state.
  - (85) "smolder" means to burn and smoke without flame.
- (96) "uncontaminated fuel" means a hydrocarbon fuel, excluding propane, that does not contain used oil, crude oil, or a hazardous waste.

#### 18 AAC 50.245. AIR EPISODES AND ADVISORIES.

#### 18 AAC 50.245. Air quality episodes and advisories for air pollutants other than PM-2.5.

(a) The department or a local air quality control program may declare an air quality episode and prescribe and publicize curtailment action if the concentration of an air pollutant in the ambient air has reached, or is likely in the immediate future to reach, any of the concentrations established in Table 6 in this subsection.

#### Table 6.

Concentrations Triggering an Air Quality Episode for Air Pollutants Other Than PM-2.5

| <b>Episode Type</b> | Air Pollutant   | Concentration in micrograms per cubic meter {and in ppm where applicable}  |  |  |  |
|---------------------|---|--|--|--|--|
| Air Alert           | Sulfur dioxide  | 365 (24-hour average)<br>{0.14 ppm}  |  |  |  |
|                     | * PM <sub>2.5</sub>   | 40 (24-hr average)   |  |  |  |
|                     | $PM_{10}$   | 150 (24-hour average)  |  |  |  |
|                     | PM <sub>10</sub> from wood burning (wood smoke control areas) | 92 (24-hour average)   |  |  |  |
|                     | Carbon monoxide   | 10,000 (8-hour average) {8.7 ppm}  |  |  |  |
| Air Warning         | Sulfur dioxide  | 800 (24-hour average) {0.31 ppm}   |  |  |  |
|                     | * PM <sub>2.5</sub>   | 150 (24-hr average)  |  |  |  |
|                     | $PM_{10}$   | 350 (24-hour average)  |  |  |  |
|                     | Carbon monoxide   | 17,000 (8-hour average)<br>{15 ppm}  |  |  |  |
| Air Emergency       | Sulfur dioxide  | 1,600 (24-hour average)<br>{0.61 ppm}  |  |  |  |
|                     | * PM <sub>2.5</sub>   | 250 (24-hr average)  |  |  |  |
|                     | PM <sub>10</sub>  | 420 (24-hour average)  |  |  |  |
|                     | PM <sub>10</sub> from wood burning (wood smoke control areas) | During an air alert, a concentration measured or predicted to exceed 92 (24-hour average), and to continue to increase beyond the concentration that triggered the air alert |  |  |  |
|                     | Carbon monoxide   | 34,000 (8-hour average)<br>{30 ppm}  |  |  |  |

- (b) The department or a local air quality control program will declare an air quality advisory if, in its judgment, air quality or atmospheric dispersion conditions exist that might threaten public health.
- (c) If the department or a local air quality control program declares an air quality advisory under
- (b) of this section, the department or a local air quality control program will
  - (1) request voluntary emission curtailments from any person issued a permit under this chapter whose stationary source's emissions might impact the area subject to the advisory; and
  - (2) publicize actions to be taken to protect public health.
- (d) Nothing in this section alters a local government's powers or obligations under a local air quality control program established under AS 46.14.400 and other local laws, as applicable. (Eff. 1/18/97, Register 141; am 10/1/2004, Register 171; am 2/28/2015, Register 213)

**18 AAC 50.246. Air quality episodes and advisories for PM-2.5.** (a) The department or a local air quality control program may declare an air quality episode and prescribe and publicize the actions to be taken if the concentrations of PM-2.5 in the ambient air has reached, or is likely in the immediate future to reach, any of the concentrations established in Table 6a in this subsection. The episode thresholds and actions prescribed for any area that has a local air quality plan included in the *State Air Quality Control Plan* adopted by reference in 18 AAC 50.030 must be consistent with the emergency episode provisions included in that plan.

Table 6a Concentrations Triggering an Air Quality Episode for PM-2.5

| <b>Episode Type</b> | Air Pollutant     | Concentration in micrograms per cubic |
|---------------------|-------------------|---------------------------------------|
|                     |                   | meter                                 |
| Air Alert           | PM <sub>2.5</sub> | 35.5 (24-hour average)                |
| Air Warning         | PM <sub>2.5</sub> | 55.5 (24-hour average)                |
| Air Emergency       | PM <sub>2.5</sub> | 150.5 (24-hour average)               |

- (b) The department or a local air quality control program authorized by the department under AS 46.14.400 will declare a PM-2.5 air quality advisory if, in its judgment, PM-2.5 air quality or atmospheric dispersion conditions exist that might threaten public health.
- (c) If the department or a local air quality control program declares a PM-2.5 air quality advisory under (b) of this section, the department or a local air quality control program will
  - (1) request voluntary emission curtailments from any person issued a permit under this chapter whose stationary source's emissions might impact the area subject to the advisory; and
  - (2) publicize actions to be taken to protect public health.
- (d) Nothing in this section alters a local government's powers or obligations under a local air quality control program established under AS 46.14.400 and other local laws, as applicable. (Eff. 2/28/2015, Register 213)

**Authority:** AS 46.03.020 AS 46.14.020 Sec. 30, ch. 74, SLA 1993 AS 46.14.010 AS 46.14.030

#### **ARTICLE 4. USER FEES.**

#### 18 AAC 50.400. PERMIT ADMINISTRATION FEES.

- (i) Except as provided in (j)(20) of this section, the fee for DEC approval of open burning under 18 AAC 50.065 is \$200.
- (j) Unless the designated regulator service is subject to a fixed fee set out in (a) (l) of this section, or to the terms of a negotiated service agreement under AS 37.10.052(b) and 18 AAC 50.403, the permittee, owner, or operator shall pay an hourly permit administration fee for a designated regulatory service. The DEC will calculate the total amount due under this subsection by multiplying the number of hours the DEC spent to provide the designated regulatory service

by the hourly rate of salary and benefits of the DEC employees who provided the designated regulatory service, and by adding to the resulting amount any other direct costs. Designated regulatory services subject to this subsection include regulator services for:

(20) DEC approval of open burning under 18 AAC 50.065, if the DEC determines that smoke incursion into a public place, into an airport, into a Class I area, into a nonattainment area for CO or PM-10, or into a maintenance area for CO or PM-10 is likely.

**Authority:** AS 44.46.025, AS 46.14.140, AS 46.14.240, AS 46.03.020, AS 37.10.050, AS 37.10.052, AS 37.10.058

# AREA-WIDE POLLUTANT CONTROL EFFORTS FOR OPEN BURNING

Control of open burning incidences for air pollution is the responsibility of the DEC. Open burning is defined as, "the burning of a material that results in the products of combustion being emitted directly into the ambient air without passing through a contaminant outlet." All open burning in the state, whether requiring written approval from the DEC or not, must be done in a way that maintains maximum combustion efficiency throughout the burning period.

Open burning at landfills is also controlled by solid waste disposal regulations, 18 AAC 60.355. Open burning is prohibited at Class I and II landfills.

#### MATERIALS THAT CANNOT BE OPEN BURNED:

- Spill absorbents and contaminated soils that are RCRA hazardous waste.
- Pesticides, halogenated organic compounds, cyanic compounds or polyurethane products burned in a way that gives off toxic or acidic gases or particulates.
- Putrescible garbage, animal carcasses, or petroleum-based materials burned in a way that causes odor or black smoke that may have an adverse effect on nearby persons or residences.
- Electrical batteries, all types and sizes.
- All liquid-form paints (e.g. in cans).
- Lead-based painted wood debris, if classified as RCRA hazardous waste. For more guidance concerning wood with lead-based paint, please contact EPA RCRA office, Diane Richardson, at 907-271-6329.
- All solvents, except those composed of water and soap/detergent solutions.
- All aerosol cans, except that those do not use chloro- or fluoro- carbon propellants.
- Asbestos or any metals or alloys containing beryllium, chromium, cobalt, arsenic, selenium, cadmium, mercury, lead, or any radioactive wastes.

- Any electrical or electronic lamps or components that contain any of the above metals/alloys (including fluorescent, high-pressure sodium, mercury vapor and metal halide lamps).
- Any plastics or other materials containing chlorine as an essential component (such as Polyvinyl Chloride - PVC pipe). However, empty containers containing salt residue may be burned (salt is any metal chloride used for thawing or ion exchange).
- Tires.
- Treated wood containing compounds such as creosote, napthlate, or tar.

#### WHO NEEDS WRITTEN APPROVAL?

Certain types of open burning require written approval from the DEC prior to the incident. These include:

#### 1. Controlled Burning For Land Clearing:

Open burning of woody debris material by farmers and developers requires written DEC approval if the intent is to clear and burn 40 acres or more per year. DEC will, in its discretion, require public notice. Open burning should be done, as rapidly and safely as other considerations permit, to develop maximum heat energy per unit time and vent the smoke to the highest elevation possible. The burn material should be as dry as possible to create a high heat energy, less smoke, and a more efficient burn. Additional requirements for land clearing burns are outlined in the ESMP.

#### 2. Controlled Burning For Resource Management (Prescribed Burning):

Prescribed burning, intentionally set fires to burn off ground and forest cover is usually, but not always, done by land management agencies. Prescribed burning is subject to obtaining written DEC approval if the intent is to clear 40 acres or more in a year. DEC will, in its discretion, require public notice. Additional requirements for resource prescribed burns are outlined in the ESMP.

#### 3. Fire Fighter Training:

Fire fighter training using structures or fuels must be conducted pursuant to 18 AAC 50.065(b), (h), and (i) and requires written DEC approval. Public notification is required unless DEC issues a written waiver for burns conducted in remote areas, where the news media is not generally available, or where no public will be affected.

A fire service may ignite and conduct training on only one main structure and its associated smaller structures at a time; examples of associated smaller structures are garages, sheds, and other outbuildings within close proximity to the main structure. Structures must be inspected for hazardous wastes and other nonburnables prior to ignition. Materials listed on the "MATERIALS THAT CANNOT BE OPEN BURNED" list (page 9 of this Guidance) are to be removed from the structure prior to ignition.

A fire service may open burn up to 250 gallons of uncontaminated fuel daily and up to 600 gallons yearly for fire fighter training without prior DEC approval, provided that the fire service give public notice of the event before burning more than 20 gallons of fuel and responds to complaints in accord with 18 AAC 50.365(j) and (k) respectively.

Fire fighter training shall be conducted pursuant to 18 AAC 50.065(b) and (h) and is subject to written DEC approval. Public notification is required according to 18 AAC 50.065(j).

#### 4. Burning Materials that Produce Black Smoke:

Open burning of petroleum-based materials, asphalt, rubber products, or other materials in a way that give off black smoke is subject to obtaining written DEC approval. In addition, DEC will, in its discretion, require public notice.

Open burning should be done using reasonable procedures to minimize adverse environmental effects and limit the amount of smoke generated.

Open burning of oil or gas well flow tests must conform to 18 AAC 50.065(b)(1) and the guidance contained in the *In situ Burning Guidelines for Alaska*. DEC intends to eliminate open burning of liquid hydrocarbons because alternative measures are generally available. If alternatives become unusable because of equipment breakdown or inclement weather, such events do not constitute the non-availability of alternatives.

#### **OPEN BURNING PROHIBITION:**

Open burning can be prohibited on an area-by-area basis if DEC issues an air quality advisory covering the area of concern. This advisory can be for a maximum of twenty-four hours but may be renewed daily. The advisory will be based on an assessment that inadequate air ventilation is available which would inhibit the dispersal of pollutants, such as inversions and low wind speeds.

#### BURN PLAN APPROVAL GUIDELINES

#### **APPROVAL ISSUANCE:**

Volume II, Section III-F of the Alaska Air Quality Control Plan incorporated by reference under 18 AAC 50.030 lists the requirements for obtaining approval to open burn. DEC has up to 30 days to issue an approval. Written approval is not automatic but must be evaluated for conformance with the following guidelines.

A contingency plan should be prepared in case of unforeseen changes in weather or other uncontrollable parameters that would affect your burn and the resultant smoke. Persons with approval must curtail their fire if air in the area is becoming overloaded or local weather factors would create smoke problems, even though no other restrictions have been imposed (i.e. wind moving directly into sensitive areas, inversions, etc.).

If any safety hazard is present, you must extinguish the fire as soon as possible. You will be held

legally responsible for any accident or adverse health effects that occur because of your open burn.

The guidelines of a burn plan should include the following:

#### 1. Indicate the location, duration, and inclusive dates considered for the burn

Provide a legal description or latitude and longitude of the location to be burned and the expected duration of both single events and the entire burning project. Minor changes or additional information for the burn plan can be discussed at the time DEC is notified by phone. At a minimum, the applicant is required to call DEC by noon at least one working day prior to ignition. Call the number listed in the Open Burn Approval Letter.

#### 2. Identify the location of all sensitive features that might be impacted by smoke

The Responsible Authority should identify on a map all sensitive features, which include population centers such as communities, cities, towns, hospitals, health clinics, nursing homes, schools (in session), campgrounds, numbered Alaska highways and roads, airports, Prevention of Significant Deterioration Class I Areas, and any other areas where smoke and air pollutants can adversely affect public health, safety, and welfare.

#### 3. Indicate how the public will be informed prior to, during, and after the burning

The best way to avoid complaints is to make sure everyone around the burn area knows when the burn will occur so they can take steps to avoid the smoke. The Responsible Authority's local contact phone number should be publicized so the public can contact you. The public must be notified at least three days prior to the anticipated burn through the local news media or the local Post Office.

# 4. Indicate how coordination with other concerned agencies, including the Responsible Authorities of sensitive features, will be carried out

Indicate how all concerned agencies will be notified prior to ignition, , including authorities in control of sensitive features identified in item 2 (such as the FAA, State Troopers, military, fire department, adjacent land managers, etc.) who are potentially affected by impaired visibility or adverse smoke impacts. Include a list of telephone numbers or email addresses of agencies that must be contacted prior to ignition.

The Department of Natural Resources, Division of Forestry (DOF) also issues burn permits; contact DOF to determine what requirements apply. The DOF burn permits are in addition to DEC burn approvals and address fire safety and other issues.

# 5. Indicate the source of the weather forecast and how it will be used to prevent smoke impacts

Identify how the local and spot weather forecast will be obtained (e.g., through the NWS)

prior to ignition of the controlled burn. Parameters that should be obtained are the predicted visibility, dispersion conditions, wind direction, and wind speed.

# 6. Indicate how weather changes will be monitored and what will be done to reduce or mitigate smoke impacts if unfavorable weather should occur after ignition

Indicate how the weather will be monitored throughout the controlled burn. Identify what actions will be taken if a wind shift or other weather change begins to create an adverse smoke impact on sensitive features identified in Item 2. For example, if an inversion is expected to occur during the night, active ignitions could be ceased.

If any safety hazard is present as a result of smoke, or if requested by the authority of a sensitive feature, all technologically feasible and economically and environmentally reasonable steps to mitigate smoke impacts must be taken.

#### 7. Indicate what will be done to validate predicted smoke dispersion

Indicate how smoke dispersion will be predicted. If a recommended method (test fire, small piles or areas, etc.) fails to indicate that acceptable smoke dispersion will occur, no fires will be ignited.

# 8. Indicate proposed techniques to be used to enhance the active fire phase and reduce the smoldering phase

Consider employing emission reduction techniques (Appendix D) to enhance the active fire phase and reduce smoldering, and indicate what is feasible to accomplish the burn objectives.

# 9. Indicate how authorities in control of sensitive features will be contacted if visibility decreases

Provide a contingency plan (Appendix E) for smoke intrusion into populated areas, Class I areas, or other smoke sensitive features as notified in item 2. Authorities having control over sensitive features identified in item 2 must be notified if visibility is expected to be decreased to less than three miles for an hour. Indicate how authorities of sensitive features will be notified if this occurs. If any safety hazard is present, or if requested by the authority of a sensitive feature, impacts must be mitigated through steps that are technologically feasible and economically and environmentally reasonable. Contingency or emergency monitoring may be needed to measure and detect smoke intrusions on sensitive features.

#### 10. Identify alternative disposal options for material being controlled burned

An evaluation of alternatives to controlled burning (Appendix F) must demonstrate that controlled burning is the only technologically feasible and economically and environmentally reasonable alternative. Identify other alternative disposal options for

material burned (e.g., marketing timber with a lumber company) or why burning is the selected alternative and why the alternatives were not used; or list any alternatives to burning that have been done to the burn units prior to ignition.

# 11. Indicate how coordination with air quality authorities having jurisdiction will take place

At a minimum, notify DEC by telephone by noon one business day prior to ignition. Call the number listed in the Open Burn Approval Letter. Include the 11 items in Section 2.2. If a multiple day burn is planned, the responsible authority need only call before the first ignition day. A call to DEC after a multiple day burn is completed is requested. If the burn is not conducted, please notify DEC within 24 hours to schedule a new burn date.

# 12. Indicate the type of vegetation to be burned, pre-burn and post-burn fuel loading estimates, and ignition technique to be used

Pre-burn fuel loading represents the amount of fuel present at the burn location (to be consumed) and should be expressed as the weight of fuel per unit area in tons per acre. The post-burn loading estimate represents the fuel remaining after the burn. The ignition technique should describe the method (e.g., hand ignition, drip torch, helitorch) and technique (e.g., strip head fire, backing fire, etc.)

# 13. For prescribed fires, indicate whether the fire is considered "anthropogenic" or "natural." Note: Land clearing burns will be considered "anthropogenic."

The WRAP document, "Policy for Categorizing Fire Emissions" explains what is considered a natural source of fire and what is considered a human-caused source.

# 14. Provide the approximate emissions expected for each burn and method used to estimate. Note: Emission estimates for Land Clearing Burns will be calculated by DEC.<sup>1</sup>

Emissions can be estimated by multiplying the amount of fuel consumed (usually expressed in tons), by an emission factor expressed in pounds per ton of fuel. Emission factors can be found on EPA's website at <a href="http://www.epa.gov/ttn/chief/ap42/ch13/">http://www.epa.gov/ttn/chief/ap42/ch13/</a>. Other emission factors or methods may also be used, including, but not limited to: CONSUME, FEPS, FOFEM, PFEP, and SASEM (Appendix D).

#### 15. Air monitoring to be conducted

Identify how the burn may affect or potentially impact air quality at smoke sensitive features, and how the visibility in Class I areas will be monitored (Appendix G). If the burn will not adversely affect visibility in a Class I area, state that there is low potential of the burn impacting visibility in a Class I area and that monitoring will not be conducted.

6/3/2015 page 22

<sup>&</sup>lt;sup>1</sup> http://www.wrapair.org/forums/fejf/docs.html

#### HOW TO OBTAIN OPEN BURNING APPROVAL:

The applicant shall submit an application for the proposed open burning, which addresses each of the eleven concerns specified above. Application forms are available from DEC, or at <a href="http://www.state.ak.us/dec/air/ap/applic.htm">http://www.state.ak.us/dec/air/ap/applic.htm</a>.

Please note that there are fees for open burning approvals. With each open burn application, the applicant shall submit a \$200 retainer payable to the State of Alaska, DEC. The cost of the approval will be \$200 unless DEC determines that there may be smoke incursion into a public place, into an airport, into a Class I area, into a non-attainment area for CO or PM-10, or into a maintenance area for CO or PM-10. If DEC determines there may be smoke incursion, then DEC will notify the applicant that DEC will charge an hourly administrative fee and direct costs for approval processing and administration. DEC will prepare and send a monthly invoice itemizing fees and direct costs to the applicant.

Open burning in compliance with these guidelines or with the approval conditions does not exempt any person from any civil or criminal liability for consequences or damages resulting from such burning, nor does it exempt any person from complying with any other applicable law, ordinance, regulation, rule, permit, order, or decrees of this or any other governmental entity having jurisdiction.

For Open Burning Questions Contact:

| Person             | Area  | Phone          | E-mail                     |
|--------------------|---|----------------|----------------------------|
| Andrew<br>Mohrmann | South Central and SW Alaska Open Burn Approvals and Complaints  | (907) 269-4718 | andrew.mohrmann@alaska.gov |
| Adam<br>Reed       | SE Alaska Open Burn<br>Approvals and Complaints                 | (907) 465-5127 | adam.reed@alaska.gov       |
| Steven<br>Hoke     | Interior and Northern Alaska Open Burn Approvals and Complaints | (907) 451-2132 | steven.hoke@alaska.gov     |

# **Appendix C**

**DEC Open Burning Approval Applications** 

**Example DEC Resource Management Burn Application** 

## ALASKA DEPARTMENT OF ENVIRONMENTAL CONSERVATION DIVISION OF AIR QUALITY, AIR PERMITS PROGRAM

Anchorage Title V Permit Supervisor 619 Ship Creek Avenue, Suite 249 Anchorage, AK 99501

#### OPEN-BURNING APPROVAL APPLICATION

#### Controlled Burning for Resource Management

Prescribed burning, intentionally setting fires to burn off ground and forest cover, is usually, but not always, done by land management agencies. Prescribed burning requires written DEC approval before starting the burn if the intent is to burn, or clear and burn 40 acres or more during a year.

When conducting prescribed burning, Land Management Agencies shall follow the Enhanced Smoke Management Plan (ESMP). The ESMP is an agreement and program plan developed and agreed upon by the Alaska Wildland Fire Coordinating Group. The purposes of the ESMP is to mitigate the nuisance, health and safety hazards to transportation, such as, roadway and airport visibility impairment, smoke sensitive features (such as hospitals, schools, and clinics) posed by smoke intrusions into populated areas; to prevent deterioration of air quality and Alaskan Ambient Air Quality Standard violations; and to reduce visibility impacts in mandatory Class I Federal Areas in accordance with Regional Haze Rules.

Phone Number:

Note: Please type or cut/paste your responses into the appropriate cells; the cells will expand as required.

#### **Person(s) Responsible:**

**Project Contact:** 

| Land Owner:                   |               | Fire Manager:                      | Applicant:                  |  |
|-------------------------------|---------------|------------------------------------|-----------------------------|--|
| Mailing Address:              |               | Mailing Address:                   | Mailing Address:            |  |
| Phone Number:                 |               | Phone Number:                      | Phone Number:               |  |
| Emergency conta               | ct number(s)  | in case of smoke intrusion:        |                             |  |
| Name:                         |               | Name:                              | Name:                       |  |
| Title / Agency                |               | Title / Agency:                    | Title / Agency:             |  |
| Primary contact<br>Phone #:   |               | Primary contact<br>Phone #:        | Primary contact<br>Phone #: |  |
| Cell or other contact #:      |               | Cell or other contact #:           | Cell or other contact #:    |  |
| 1. LOCATION                   | AND DATE      | S OF PROPOSED BURN                 |                             |  |
| Indicate the locat            | ion, duration | , and inclusive dates considered f | or the burn:                |  |
| Legal Description Burn Sit    |               |                                    |                             |  |
| Physical Location<br>Burn Sit |               |                                    |                             |  |
| Anticipated Burn Date(s):     |               | Anticipated                        | Duration of Each Event:     |  |
|                               |               |                                    |                             |  |

| 2. BU  | RN SUMMARY  |           |                 |          |                                |                                      |   |  |  |
|--|---|-----------|-----------------|----------|--------------------------------|--------------------------------------|---|--|--|
| Locat  | ion of Burn (please check):                                       |           |                 |          |                                |                                      |   |  |  |
|  | KP = Kenai Peninsula  |           |                 |          |                                | DJ = I                               | Delta Junction  |  |  |
|  | SE = Southeast  |           |                 |          |                                | AL = Aleutian (inc. Kodiak, Iliamna) |   |  |  |
|  | MS = Mat-Su Borough   |           |                 |          | FBX = areas north of Talkeetna |                                      |   |  |  |
|  | 0 ( )   |           |                 |          |                                | 3.6.1.1                              | 1.5 (9/   |  |  |
|  | One time event? (yes or no)                                       |           |                 |          |                                | Multij                               | ple Events? (yes or no)   |  |  |
| Total a  | acreage to be burned and/or clear<br>i:                           | red and   |                 |          |                                |                                      |   |  |  |
| Acrea  | ge to be burned per event (if app                                 | licable): |                 |          |                                |                                      |   |  |  |
| Permit   | Approval Requested Length:  |           | 1 Ye            | ar       |                                | Multi-                               | Year  |  |  |
|  | ulti-year permit approval is requeing years: Attach a map as nece |           |                 |          |                                |                                      | pjects will be burned during each of the arning will occur.   |  |  |
| Indica   | ate the type of vegetation to be                                  | hurned (  | nleas           | e check) | ,•                             |                                      |   |  |  |
| marce  | 1 = Broadcast, forested, not pile                                 |           | _               | e check) | <u>.</u>                       | 4 = Mag                              | chine piled slash   |  |  |
|  | 2 = Range/tundra  | ,         |                 |          |                                |                                      | d piled slash   |  |  |
|  | 3 = Wildlife habitat improveme                                    | ent       |                 |          |                                |                                      | lerstory burns  |  |  |
| Due b  | urn and post-burn fuel loading                                    |           | 00.             |          |                                |                                      | constant of the second of the |  |  |
| 116-0  |   |           | es.             |          |                                |                                      | F   |  |  |
|  | Size class (inches diamet   |           |                 |          |                                |                                      | Cons/acre (estimated):  |  |  |
|  |   | 0.00      | ) to 0.2        | 25       |                                |                                      |   |  |  |
|  |   | 0.25      | to 1.0          | 00       |                                |                                      |   |  |  |
|  |   | 1.00      | ) to 3.0        | 00       |                                |                                      |   |  |  |
|  |   | 3.00      | ) to 9.0        | 00       |                                |                                      |   |  |  |
|  | Ι   | Live Crov | vn Ma           | iss      |                                |                                      |   |  |  |
|  | Abo   | ve Grou   | nd Ma           | ISS      |                                |                                      |   |  |  |
|  | Duff L  | ayer (DM  | IC, D           | C)       |                                |                                      |   |  |  |
|  |   |           | Tota            | al:      |                                |                                      |   |  |  |
| Ignitio  | on techniques to be used (pleas                                   | e describ | e):             |          |                                |                                      |   |  |  |
|  |   |           |                 |          |                                |                                      |   |  |  |
|  |   |           |                 |          |                                |                                      |   |  |  |
| Provide the approximate PM, CO, VOC and NOx emissions expected for each burn and method used to estimate. Emissions can be estimated by multiplying the approximate level of activity, which is the amount of fuel consumed, usually expressed in tons, by an emission factor which is expressed in pounds per ton of material burned. Applicants may use wildfire emission factors, AP-42 factors, or other factors or methods if they are more specific to Alaskan fuels and conditions. AP-42 emission factors can be found on EPA's website: <a href="http://www.epa.gov/ttn/chief/ap42/ch13/">http://www.epa.gov/ttn/chief/ap42/ch13/</a> . |   |           |                 |          |                                |                                      |   |  |  |
|  | Burn Area:  |           | Expec           | ted Emi  | ssions:                        |                                      | Method Used to Estimate Emissions:  |  |  |
|  |   |           | Ton per year PM |          | ear PM                         |                                      |   |  |  |

6/3/2015 page 27

Ton per year CO

| Ton per year VOC |  |
|------------------|--|
| Ton per year NOx |  |

| 3. S  | 3. SMOKE MANAGEMENT  |               |  |                     |  |                 |  |  |
|---|--|---------------|--|---------------------|--|-----------------|--|--|
| Hav   | Have you developed a Smoke Management Plan for this burn (please check)?                     |               |  |                     |  |                 |  |  |
| Yes (Please attach and show ratings below)  No [Complete Attachment 1 (Smoke Complexity) and provide ratings below] |  |               |  |                     |  |                 |  |  |
| The   | The Smoke Management Complexity ratings for this open burn are (check appropriate category): |               |  |                     |  |                 |  |  |
|   | Risk:  | Low (1 point) |  | Moderate (2 points) |  | High (3 points) |  |  |
| Potential Consequences: Low (1 point)   |  |               |  | Moderate (2 points  |  | High (3 points) |  |  |
| Technical Difficulty: Low   |  | Low (1 point) |  | Moderate (2 points  |  | High (3 points) |  |  |

| Complete Attachment 2 (Public Health Impact Complexity) included with this application. Summarize the Smoke Management Public Health Impact Complexity below (check appropriate category): |               |                    |                 |  |  |  |  |
|--|---------------|--------------------|-----------------|--|--|--|--|
| Risk: Low (1 point) Moderate (2 points) High (3 points)  |               |                    |                 |  |  |  |  |
| Potential Consequences:  | Low (1 point) | Moderate (2 points | High (3 points) |  |  |  |  |
| Technical Difficulty:  | Low (1 point) | Moderate (2 points | High (3 points) |  |  |  |  |

| Indicate the overall Smoke Management / Public Health Impact Complexity Rating Score for this burn (i.e., the total score of the above six ratings points): Overall rating may be reduced through smoke mitigation efforts outlined in the complexity rating descriptions. |  |                        |  |                              |  |                   |
|--|--|------------------------|--|------------------------------|--|-------------------|
| Revised overall smoke /health complexity rating with mitigation applied:   |  | Low<br>(6-8<br>points) |  | Moderate<br>(8-12<br>points) |  | High (>12 points) |

#### Indicate whether the fire is considered "anthropogenic" or "natural."

anthropogenic: a categorization that designates which fire emissions contribute to visibility impairment in a Federal Class I area. "Anthropogenic" emissions must be controlled to achieve progress toward the 2064 natural conditions goal for each Federal Class I area in Alaska. This classification includes natural and human-caused ignitions. Most fire emission sources are classified as "anthropogenic." Prescribed fire is an "anthropogenic" source, except where it is utilized to maintain an ecosystem that is currently in an ecologically functional and fire resilient condition (in which case it is classified as a "natural" source.)

natural: a categorization that designates which fire emissions can result in a natural reduction of visibility for each Federal Class I area in Alaska. This classification includes natural and human-caused ignitions. Wildfire that is suppressed by management action is a "natural" source. Wildfire, when suppression is limited for safety, economic, or resource limitations, remains a "natural" source. Wildfires managed for resource objectives are classified the same as prescribed fires. Native American cultural burning for traditional, religious, and ceremonial purposes is a "natural" source.

Further clarification regarding the differences between "anthropogenic" and "natural" are explained in the WRAP document "Policy for Categorizing Fire Emissions." This document is available at <a href="http://www.wrapair.org/forums/fejf/docs.html">http://www.wrapair.org/forums/fejf/docs.html</a>

#### 4. SENSITIVE FEATURES

Sensitive Features include population centers such as communities, cities, towns, hospitals, health clinics, nursing homes, schools (in session), camp grounds, numbered Alaska highways and roads, airports, Prevention of Significant Deterioration Class I Areas, where smoke and air pollutants can adversely affect public health, safety, and welfare.

#### Include a map of the proposed burn area.

- a. Indicate multiple burn sites (if any) within the proposed burn area;
- b. List sensitive features as described below that may be adversely affected by low level smoke and distance of those areas from proposed burn area(s);
- c. List sensitive features that may be adversely affected long-range transport of smoke and distance of those areas from proposed burn area(s).

How many maps are attached?

#### **5. MITIGATION:**

If any safety hazard is present, or if requested by the authority of a Sensitive Feature, you must mitigate impacts through steps that are technologically feasible and economically and environmentally reasonable. Contingency or emergency monitoring may be needed to measure and detect smoke intrusions on Sensitive Features. Failure to have an effective mitigation measure may, in some cases, result in the application not being approved.

Indicate how authorities in control of Sensitive Features will be contacted if air quality degrades (visibility may be used as an indicator of air quality). Provide a contingency plan for smoke intrusion into Sensitive Feature areas. Indicate how you will notify Authorities having control over Sensitive Features identified above if visibility is expected to be decreased to less than three miles for an hour.

| Is the burn expected to generate low-level smoke, transported locally?   |      | Yes      |       | No |
|--|------|----------|-------|----|
| If yes, could people coming into the proposed burn locality be adversely affected by smoke?  |      | Yes      |       | No |
| If yes, what mitigation practices / contingency plans are proposed to help keep the smoke from Features near to the burn site?               | affe | cting Se | nsiti | ve |
|  |      |          |       |    |
| Is the burn expected to be large enough (>1000 acres) or hot enough to create a smoke plume that is transported to upper level air currents? |      | Yes      |       | No |
| If yes, what mitigation practices / contingency plans are proposed to help keep the smoke from Features far from the burn site?              | affe | cting Se | nsiti | ve |
|  |      |          |       |    |

#### 6. PUBLIC NOTICE

The Responsible Authority's / Fire Manager's local contact phone number should be publicized. The public must be notified at least three days prior to the anticipated open burn through the local news media or the local Post Office.

**Indicate how the public will be informed prior to, during, and after the burning.** How will you notify persons in control of the sensitive features identified on your map of your anticipated burn?

Indicate how you will coordinate with other concerned agencies, including the Responsible Authorities of sensitive features identified above (such as the FAA, State Troopers, military, fire department, adjacent land managers, etc.). Include a list of telephone numbers or email addresses of agencies you will contact prior to ignition.

**Indicate how you will coordinate with DEC Air Quality.** At a minimum, the DEC Meteorologist must be notified two (2) weeks prior to anticipated project ignition (907-269-7676). If your application is approved, a conference should be scheduled for 24 - 96 hours prior to the actual burn for a burn-weather call

Attach a copy of your approval for the DNR - Forestry Division Open Burn Permit for your planned activity, or explain below why a DNR Burn Permit is not required.

#### 7. METEOROLOGICAL / WEATHER FORECASTING

The Division's meteorologist is responsible for ensuring, from the Department's standpoint, that smoke from a prescribed burn does not adversely impact the public. To allow their participation in the burn decision making process, please ensure that this application is completed and submitted at least 2 weeks prior to a scheduled burn so they can participate in pre-burn planning events 1-2 days prior to ignition.

**Indicate how weather forecasts will be obtained and used to prevent smoke impacts.** Identify how the local and spot weather forecast will be obtained prior to ignition of the open burn. *Parameters that should be obtained are the predicted visibility, dispersion conditions, transport and local area wind direction, and wind speed.* 

Indicate how weather changes will be monitored.

**Explain what will be done to reduce or mitigate smoke impacts if unfavorable weather should occur after ignition.** *If any safety hazard is present, or if requested by the Authority of a Sensitive Feature, you must take technologically feasible and economically and environmentally reasonable steps to mitigate smoke impacts.* 

Identify what you will do if a wind shift or other weather change begins to create an adverse smoke impact on Sensitive Features previously.

**Indicate what will be done to validate predicted smoke dispersion.** Note: If a test fire, small piles or areas fire, etc. fails to indicate that acceptable smoke dispersion will occur, no fires are to be ignited.

| Will | air monitoring be conducted during the burn (check applicable boxes)?   |
|------|---|
|      | <b>No, monitoring will not be conducted during the burn</b> . Explain why air quality monitoring for particulates should not be necessary for this burn.  |
|      |   |
|      | <b>Yes, monitoring will be conducted</b> . Describe the numbers and placement of monitors to be used, how often the data will be collected / stored, how the results will affect the burn operations, and where the monitoring data can be accessed by DEC staff. |
|      |   |
| den  | tify how the effect of the fire on air quality at Sensitive Features, and visibility in Class I areas will be monitored.  |

YES NO

YES

NO

Indicate proposed techniques to be used to enhance the active fire phase and reduce the smoldering phase. Consider employing emission reduction techniques before, during, and after the fire. Indicate what is feasible to

#### 8. OTHER DISPOSAL OPTIONS

**Identify alternative disposal options for material being open burned.** An evaluation of alternatives to open burning must demonstrate that open burning is the only technologically feasible and economically and environmentally reasonable alternative.

Identify other alternative disposal options for material burned or explain why burning is the selected alternative and why the alternatives were not used.

List any alternatives to burning that have been done to the burn units prior to ignition.

The applicant will supply monitoring equipment and personnel (Check Yes or No)

time and materials will be charged for DEC services (Check Yes or No)

The applicant requests DEC supply monitoring equipment and personnel, and acknowledges that

| Based on information and belief formed after reasonable inquiry, I certify that the statements and inform attached to this document are true, accurate, and complete. |      |                          |      |                        |      |  |
|---|------|--------------------------|------|------------------------|------|--|
| Landowner Signature   | Date | Fire Manager Signature   | Date | Applicant Signature    | Date |  |
| Printed Name of Landov  | wner | Printed Name of Fire Man | ager | Printed Name of Applie | cant |  |

**Certification:** (If signing as an Authorized Agent, please submit a copy of your authority to do so.)

With each open burn application, submit a \$200 retainer payable to the State of Alaska, DEC. The cost of the approval will be \$200 unless DEC determines there may be smoke incursion into a public place, into an airport, into a Class I area, or into a non-attainment area or maintenance area for CO or PM-10. If DEC determines there may be smoke incursion, DEC will notify the applicant that an hourly administrative fee and direct costs for approval processing and administration will be charged. DEC will prepare and send a monthly invoice itemizing fees and direct costs to the applicant.

Send each open burn application and check to:

ADEC Air Permits Program Anchorage TV Permit Supervisor Open Burn Request 619 Ship Creek Avenue, Suite 249 Anchorage, AK 99501

Your approval may be issued within 30 days. If approved, notification and burn summary requirements will be outlined in your letter of approval.

A copy of the open burning guidelines may be obtained through our website: http://www.dec.state.ak.us/air/ap/docs/obrguide.pdf

**Example DEC Land Clearing Burn Application** 

### ALASKA DEPARTMENT OF ENVIRONMENTAL CONSERVATION DIVISION OF AIR QUALITY, AIR PERMITS PROGRAM

Anchorage Title V Permit Supervisor 619 E. Ship Creek, Suite 249 Anchorage, AK 99501

#### **OPEN-BURNING APPROVAL APPLICATION**

#### Controlled Burning for Land Clearing

Open burning of woody debris material by farmers and developers requires written DEC approval before lighting if the intent is to burn, or clear and burn, 40 acres or more during a year.

When conducting land clearing or agricultural burning, landowners and/or developers are encouraged to follow the Enhanced Smoke Management Plan (ESMP). The ESMP is an agreement and program plan developed and agreed upon by the Alaska Wildland Fire Coordinating Group. The purposes of the ESMP are to mitigate the nuisance, health, and safety hazards to transportation and smoke sensitive features posed by smoke intrusions into populated areas; to prevent deterioration of air quality and Alaskan Ambient Air Quality Standard violations; and to reduce visibility impacts in mandatory Class I Federal Areas in accordance with Regional Haze Rules.

Transportation concerns include roadway and airport visibility impairment; smoke sensitive features include hospitals, schools, clinics and etc.

Note: Please type or cut/paste your responses into the appropriate cells; the cells will expand as required.

### Person(s) Responsible:

| Project Contact:  | Phone Number:                        |  |  |  |  |  |
|---|--------------------------------------|--|--|--|--|--|
| Land Owner:   |                                      |  |  |  |  |  |
| Mailing Address:  |                                      |  |  |  |  |  |
| Physical Address:   |                                      |  |  |  |  |  |
| Phone Number:   |                                      |  |  |  |  |  |
| If the fire is being actively managed by someone other than the landowner, please provide their name and phone numbers: |                                      |  |  |  |  |  |
| Name:   |                                      |  |  |  |  |  |
| Phone Number:   | Cell phone number:                   |  |  |  |  |  |
| Emergency contact no  | umber(s) in case of smoke intrusion: |  |  |  |  |  |
| Nan   | ne:                                  |  |  |  |  |  |
| Title / Ager  | ncy                                  |  |  |  |  |  |
| Primary contact Phone   | #:                                   |  |  |  |  |  |
| Cell or other contact   | #:                                   |  |  |  |  |  |

| 1. LOCATION AND DATES OF PROPOSEI   | D BURN               |                                |                      |  |
|---|----------------------|--------------------------------|----------------------|--|
| Indicate the location, duration, and inclusive d                          | ates conside         | ered for the burn:             |                      |  |
| Legal Description of Burn Site(s):  |                      |                                |                      |  |
| Physical Location of Burn Site(s):  |                      |                                |                      |  |
| Anticipated Burn Date(s):   | Anticipated          | Duration of Each Evo           | ent:                 |  |
| 2. BURN SUMMARY Location of Burn (please check below). Please             | include a ge         | eneral map of the are          | ea showing where the |  |
| burn is in relation to the nearest community or                           |                      | es.                            |                      |  |
| KP = Kenai Peninsula  |                      | DJ = Delta Juncti              |                      |  |
| SE = Southeast  |                      | `                              | nc. Kodiak, Iliamna) |  |
| MS = Mat-Su Borough   |                      | FBX = areas north of Talkeetna |                      |  |
| OL = Other Location, please specify:                                      |                      |                                |                      |  |
| One time event? (yes or no)   |                      | Multiple Events? (             | yes or no)           |  |
| Total acreage to be burned and/or cleared and                             | burned:              |                                |                      |  |
| Acreage to be burned per event (if app.                                   | licable):            |                                |                      |  |
| Estimated number of piles   | s/berms:             |                                |                      |  |
| Estimated composition of piles  | s/berms:             |                                |                      |  |
| Estimated pile/be   | rm size:             |                                |                      |  |
| Do piles/berms contain less than 5% non-comb (such as soil, snow,         |                      |                                |                      |  |
| Are piles/berms longer than 1000 feet without a fire                      | e break?             |                                |                      |  |
| Are piles/berms loosely stacked to allow for natural                      | al draft?            |                                |                      |  |
| Have the piles/berms been cured for one year is                           | prior to<br>gnition? |                                |                      |  |
| How do you propose to extinguish the piles/be necessary? (i.e., excessive |                      |                                |                      |  |
| Can this be accomplished within two                                       | hours?               |                                |                      |  |
| Permit Approval Requested Length:   |                      | One Event                      | Multiple Events      |  |

If a multi-year permit approval is requested, indicate which portions of the projects will be burned during each of the following years. Multi-Year permits will require a renewal application each year and are subject to the same fee. Attach a map as necessary to further indicate where/when burning will occur.

| Indicate the type of vegetation to be burned (please check): |                            |  |  |  |
|--|----------------------------|--|--|--|
| 1 = Broadcast, forested, not piled, black spruce, shrub      | 5 = Hand piled slash       |  |  |  |
| 2 = Broadcast, forested, not piled, white spruce             | 6 = Grassland / crop field |  |  |  |
| 3 = Range/tundra   | 7 = Other (explain below)  |  |  |  |
| 4 = Machine piled slash                                      |                            |  |  |  |
|  |                            |  |  |  |

#### Describe ignition techniques to be used:

Note: DEC will calculate the emissions from this burn from the information included in the application.

#### 3. OTHER DISPOSAL OPTIONS

Identify alternative disposal options for material burned (such as marketing timber) and explain why they were not used. An evaluation of alternatives to open burning must demonstrate that open burning is technologically, economically, and environmentally the best alternative.

List any alternatives to burning that have been done to the burn units prior to ignition.

#### 4. SENSITIVE FEATURES

Sensitive Features include population centers such as communities, cities, towns, hospitals, health clinics, nursing homes, schools (in session), camp grounds, numbered Alaska highways and roads, airports, and Class I Areas, where smoke and air pollutants can adversely affect public health, safety, and welfare.

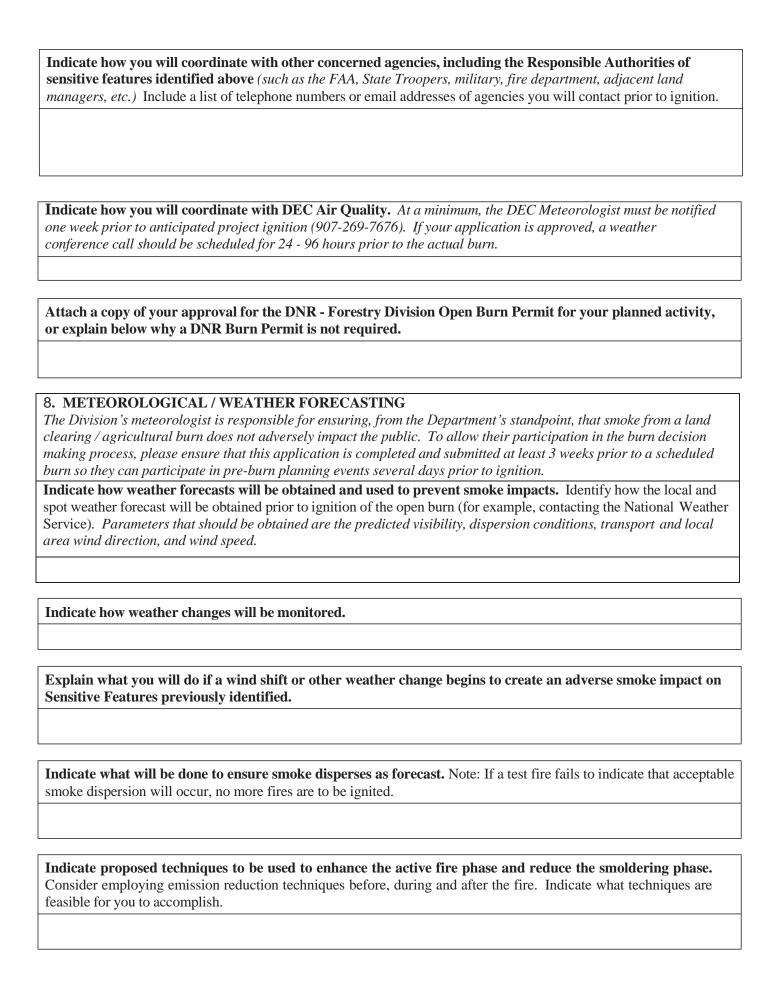
Include a map of the proposed burn area showing all sensitive features within a five mile radius. Additional maps are encouraged.

- a. Indicate multiple burn sites (if any) within the proposed burn area;
- b. List sensitive features as described above that may be adversely affected by low level smoke and distance of those areas from proposed burn area(s);
- c. List sensitive features that may be adversely affected by long-range transport of smoke and distance of those areas from proposed burn area(s).

| How many maps are attached? |  |
|-----------------------------|--|
|                             |  |

|        | primary goal is to manage smoke to mitigate impacts on public health and visibility. Depending upon  |  |  |  |  |
|--------|--|--|--|--|--|
| _      | the potential for smoke incursions, special mitigation procedures may be required. The State of Alaska uses  |  |  |  |  |
|        | lowing chart from Montana to relate visibility, as impacted by smoke, with air quality concentrations: www.deq.state.mt.us/FireUpdates/VisibilityRanges.asp. If you have questions while completing the  |  |  |  |  |
| Smoke  | Management portion of the application, please contact DEC for assistance.  |  |  |  |  |
| Out of | each group of 3 or 4 statements relating to smoke management issues, please check the one that   |  |  |  |  |
| most a | ccurately describes your land clearing open burn:  |  |  |  |  |
|        | The project will only produce smoke for less than 1 day. No smoke related impacts to remote residences, roads or other facilities.   |  |  |  |  |
|        | The project will produce smoke for 1 - 3 days or the smoke will be barely visible to the public. Minor or no smoke related impacts to isolated residences, remote roads or other facilities.   |  |  |  |  |
|        | The project will produce smoke visible to the public over 4 - 7 days. Vistas, roads, and some residences may experience short-term decreases in visibility.  |  |  |  |  |
|        | The smoke will be readily visible to the public and last more than 7 days. Vistas, roads, and some residences may experience longer-term decreases in visibility or significant decreases in visibility over the short-term. Smoke may affect smoke sensitive areas. |  |  |  |  |
|        | Smoke will not extend into local communities or travel aloft to distant communities. Little impact expected on public health from smoke.   |  |  |  |  |
|        | Smoke will be around the public with potential impact to sensitive individuals who may need to take action to protect themselves.  |  |  |  |  |
|        | Smoke will impact communities in the vicinity of the fire or in the distance - the public will be impacted by smoke from this fire. Sensitive people and some healthy individuals may be required to take precautionary actions or need medical attention.           |  |  |  |  |
|        | No special operational precautions required to protect public health.  |  |  |  |  |
|        | Consideration of operational actions will need to be undertaken to ensure protection of potentially impacted public.   |  |  |  |  |
|        | Action will be required to protect public health; air quality monitoring will be necessary.  |  |  |  |  |
|        | No operational difficulties (wind direction, weather) are expected.  |  |  |  |  |
|        | Burn window(s) may be reduced by weather / dispersion conditions.  |  |  |  |  |
|        | Burn window opportunities are limited by weather / dispersion conditions. Accelerated mop up may be planned to reduce smoke impacts.   |  |  |  |  |
|        |  |  |  |  |  |
|        | I do not know what smoke impacts my fire will cause, please provide assistance.  |  |  |  |  |
| Note:  | All land clearing / agricultural burns will be considered "anthropogenic" (human caused n).  |  |  |  |  |

| 6. MITIGAT  | TION:  |                  |                        |               |          |
|---|--|------------------|------------------------|---------------|----------|
| through steps   | azard is present, or if requested by the author<br>that are technologically feasible and economic  | ically and envir | onmentally reasonable  |               |          |
|   | itigation measure may, in some cases, result i   |                  |                        |               |          |
| be used as an<br>Indicate how y   | Indicate how authorities in control of Sensitive Features will be contacted if air quality degrades (visibility may be used as an indicator of air quality). Provide a contingency plan for smoke intrusion into Sensitive Feature areas. Indicate how you will notify Authorities having control over Sensitive Features identified above if visibility is expected to be decreased to less than three miles for an hour. |                  |                        |               |          |
|   |  |                  |                        |               |          |
| What mitigation near to the bur   | on practices / contingency plans are proposed on site?   | to help keep th  | e smoke from affecting | g Sensitive 1 | Features |
|   |  |                  |                        |               |          |
| _   | pected to be large enough (>1000 acres) or horansported to upper level air currents?   | t enough to cre  | ate a smoke            | Yes           | No       |
|   | itigation practices / contingency plans are proom the burn site?   | posed to help k  | eep the smoke from af  | fecting Sen   | sitive   |
|   |  |                  |                        |               |          |
|   |  |                  |                        |               |          |
| 7 DIDLICA   | NOTICE   |                  |                        |               |          |
| 7. PUBLIC NOTICE  The Responsible Individual's local contact phone number should be publicized. The public must be notified at least three days prior to the anticipated open burn through the local news media, the local Post Office, or by individual communication (written documentation is best). |  |                  |                        |               |          |
| <b>Indicate how the public will be informed prior to, during, and after the burning.</b> How will you notify persons in control of the sensitive features identified on your map of your anticipated burn?  |  |                  |                        |               |          |
|   |  |                  |                        |               |          |
| If burning is to occur within a non-urban area, list neighbors within a one-mile radius of the burn area. Use additional sheets if necessary.   |  |                  |                        |               |          |
| Name:   |  | Name:            |                        |               |          |
| Address:  |  | Address:         |                        |               |          |
| Telephone:  |  | Telephone:       |                        |               |          |
|   |  |                  |                        |               |          |
| Name:   |  | Name:            |                        |               |          |
| Address:  |  | Address:         |                        |               |          |
| Telephone:  |  | Telephone:       |                        |               |          |



| DEC may require monitoring for certain burns. Such burns are typically large-scale or very close to so         | ensitive |  |  |
|--|----------|--|--|
| features. The monitoring requirements, if any, will be addressed within the approval process. If monitoring is |          |  |  |
| required, DEC may supply monitoring equipment and personnel. The applicant acknowledges that time and          |          |  |  |
| materials will be charged for DEC services.  | Yes      |  |  |
| If applicable, identify how the effect of the fire on air quality at Sensitive Features will be monitored.     |          |  |  |
|  |          |  |  |
|  |          |  |  |

If any safety hazard is present, or if requested by the persons in control of a sensitive area, you must mitigate the smoke impact of the fire as quickly as possible. You will be held legally responsible for any accidents or adverse health effects that occur because of your open burn.

**Certification:** (If signing as an Authorized Agent, please submit a copy of your authority to do so.)

Based on information and belief formed after reasonable inquiry, I certify that the statements and information in and attached to this document are true, accurate, and complete.

| Landowner Signature       | Date | Fire Manager Signature (if applicable) Da    | ate |
|---------------------------|------|--|-----|
| Printed Name of Landowner |      | Printed Name of Fire Manager (if applicable) |     |

With each open burn application, submit a \$200 retainer payable to the State of Alaska, DEC. The cost of the approval will be \$200 unless DEC determines there may be smoke incursion into a public place, into an airport, into a Class I area, or into a non-attainment area or maintenance area for CO or PM-10. If DEC determines there may be smoke incursion, DEC will notify the applicant that an hourly administrative fee and direct costs for approval processing and administration will be charged. DEC will prepare and send a monthly invoice itemizing fees and direct costs to the applicant.

Send each open burn application and check to:

ADEC Air Permits Program Anchorage TV Permit Supervisor Open Burn Request 619 E. Ship Creek, Suite 249 Anchorage, AK 99501

Your approval may be issued within 30 days. If approved, notification and burn summary requirements will be outlined in your letter of approval.

A copy of the open burning guidelines may be obtained through our website: <a href="http://www.dec.state.ak.us/air/ap/docs/obrguide.pdf">http://www.dec.state.ak.us/air/ap/docs/obrguide.pdf</a>

# **Example DEC Open Burn Approval**

# Alaska Department of Environmental Conservation Air Quality Program Open Burn Approval Controlled Burning for Resource Management

**Approval Number:** AQXXX **Expiration Date:** October 31, 2015

**Applicant:** 

**AFS Military Zone** 

P.O. Box 35005, Mil Zone AK-316 Fort Wainwright, AK 99703

**Contact:** 

**Location:** Fort Wainwright Small Arms Range, Total of 2,825 acres

**Description of Burn Unit:** Fort Wainwright Small Arms Range (Township I south, Range 1 west, Section 24 and 25 / Township 1 south, Range I east, Sections 19, 20, 29 and 30, Fairbanks Meridian), has an anticipated two to eight day event to burn between **April 1 and October 31, 2015**. The area is located on Fort Wainwright Army (FWA) Base southeast of Fairbanks, Alaska, adjacent to the Richardson Highway. The total area consists of 2,825 acres, which includes the Small Arms Complex at 2,769 acres, Ammo Supply Point at 31 acres, and hand piles at 1-25 acres. The Small Arms Complex is divided into 5 units: Unit 1 at 237 acres; Unit 2 at 413 acres; Unit 3 at 263 acres; Unit 4 at 386 acres; and Unit 5 at 745 acres. On the north and west the flat burn area is bounded by gravel roads, on the south and east the burn area is bounded by two-track dirt roads and the dyke road. The goals of the prescribed burn are to reduce the chance of wildfire, by reducing grassy thatch fuel loading, and reduce part of the unexploded ordnance and munitions hazards by attempting to detonate them with the use of the prescribed fire. Fuels range from grass and mixed shrubs to black spruce /hardwood mix at approximately 1.7 tons/acre. Matted grass is the primary fire carrier.

Sensitive areas are noted at: Richardson Highway 1/3 mile north; Ladd Army Airfield 1.5 miles north; Badger Rd 1/2; Fort Wainwright ½ mile north and northwest; residential areas 1/2 mile north, E, and W; Fairbanks 1 mile northwest; North Pole 7 miles east.

\_\_\_\_\_

The State of Alaska Department of Environmental Conservation (ADEC), under the authority of AS 46.03, AS 46.14 and 18 AAC 50, issues this written approval to the Alaska Fire Service for controlled burning to manage forest land, vegetative cover, fisheries, or wildlife habitat (18 AAC 50.065(g)).

This approval is subject to the following conditions:

- 1. Provide a copy of this burn approval to the Burn Boss and keep a copy at the burn unit staging area during the burn.
- 2. Air Meteorologist Notification: Contact ADEC Air Meteorology staff at (907) 269-7676 at least one week prior to a scheduled burn to arrange the Meteorologist's participation in the pre-burn weather conference scheduled with your fire weather team prior to ignition. Our meteorologist will provide an

independent evaluation of the predicted fire weather forecast to assist in the burn decision making process.

- 3. If the anticipated active fire phase and/or the smoldering fire phase lengths are different than those in the approved application, please contact ADEC meteorology staff at (907) 269-7676. If the burn is not conducted, please notify the ADEC Meteorologist within 24 hours of canceling the scheduled burn. Please provide a new anticipated burn date at that time if possible.
- 4. Air Permits Notification: Notify ADEC by noon the business day prior to any planned burn, telephone: (907) 451-5173 (Fairbanks Administrative Clerk), Fax: (907) 451-2187, or email: <a href="mailto:dec.AQ.airreports@alaska.gov">dec.AQ.airreports@alaska.gov</a>.

#### Notification shall include:

- a) Open Burn Approval number;
- b) Authorized Agency Name;
- c) Burn Location;
- d) Burn Date(s);
- e) Contact Name During Burn;
- f) Contact Telephone Number;
- g) Description of how and when the Test Burn will be completed (prescribed and land clearing only);
- h) Estimated Duration of Active Firing (ignition) Phase (prescribed burning only);
- i) Estimated Duration of the Smoldering Phase (prescribed burning only);
- j) Description of Pre-Burn Public Notices; and
- k) Consideration of weather forecast and air quality advisories in area of burn.
- 5. Notify the public through the local news media (if available in the nearest community to the burn site) or at the local Post Office at least three days prior to the burn (18 AAC 50.065 (j)). The public notice shall contain:
  - a) Contact name;
  - b) Contact's telephone number;
  - c) Location of the burn;
  - d) Burn dates; and
  - e) Brief description of activity (such as what is to be burned and why).
- 6. Notify the local fire departments, the Federal Aviation Administration Office and/or the Airport Control Tower before each burn event.
- 7. Record complaints received concerning excess smoke (if any), including name, phone number of complainant and any corrective action taken (18 AAC 50.065(k)). Maintain records of complaints during the life of this approval and provide copies of the records to the department upon request.
- 8. PM-2.5 Nonattainment Areas. As provided under 18 AAC 50.065(f): Open burning is prohibited between November 1 and March 31.
- 9. Do not conduct burning during stagnant air conditions (fogs or inversions) or when air quality advisories have been posted for that airshed. If weather conditions change after ignition such that any "sensitive feature" (as listed in the Open Burning Policy & Guidelines) is adversely impacted, extinguish the burn as soon as possible. Air Quality Advisory information for the state may be found

at <a href="https://myalaska.state.ak.us/dec/air/airtoolsweb/AirQualityAdvisories/Advisories.aspx">https://myalaska.state.ak.us/dec/air/airtoolsweb/AirQualityAdvisories/Advisories.aspx</a>, or telephone (907) 269-7676 Please also check with the Fairbanks North Star Borough for any local air quality advisories.

- a. When conducting this burn, if winds are from the east or south, low-level smoke may quickly impact smoke sensitive areas (the Richardson Highway and Ft Wainwright Airfield to the north, residential areas to the west). It is advised to avoid burning under southerly or easterly wind flow; in any event, be sure to monitor smoke movement to prevent impacting these sensitive areas that are in close proximity to the burn.
- 10. Use test burns to evaluate smoke dispersion.
- 11. Follow the Enhanced Smoke Management Plan adopted by the Alaska Air Quality Committee in October 2003 and updated June 2009. You may find the plan at <a href="http://www.dec.alaska.gov/air/OpenBurn/OpenBurn.htm">http://www.dec.alaska.gov/air/OpenBurn/OpenBurn.htm</a>.
- 12. As required by Appendix D of the Enhanced Smoke Management Plan, *Post-burn Data Reporting*, please submit a summary to the ADEC Air Permits Program, 610 University Avenue, Fairbanks, AK 99709-3643, <u>AND</u> to 619 E. Ship Creek Ave., Ste. 249, Anchorage, AK 99501, Attn: Non-Point Section Manager, within 30 days of the completion of each burn. The summaries shall include the following information:
  - a) Authorized agency and approval number;
  - b) Date of burn(s);
  - c) Burn location(s);
  - d) Total area of burned(s);
  - e) Fuel type(s);
  - f) Pre-burn fuel loading information; Land managers who are unfamiliar with estimating pre-burn fuel loading should ask ADEC to supply them with information, guidance documents, and models that are currently used to compile this information. Estimates of fuel loading are all that are necessary, and only for Size Class C burns (greater than 10 acres).
  - g) Fuel consumption: The amount of fuel actually consumed expressed in tons/acres. Pre-burn numbers are acceptable if actual numbers cannot be determined.
  - h) Predominant configuration of the fuel burned: piled, windrows, broadcast, or underburn.
  - i) Type of burn: "anthropogenic" or "natural" classification;
    - i. "Anthropogenic" is defined as a fire that is produced by human activities.
    - . "Natural" is defined as a fire that was ignited by lightning or other natural causes.
  - j) Emission reduction techniques used: Describe any burning techniques applied that reduced the actual amount of emissions. For example, changing ignition timing to allow for more efficient combustion.
  - k) Description of public notifications made;
  - 1) Verification of weather forecasts and area air quality advisory status for the event date(s); and
  - m) List of complaints received concerning excess odors or smoke (if any), including name, phone number of complainant and any corrective action taken.

This approval does not constitute a permit or approval from any agencies other than ADEC Division of Air Quality; other agency permits or approvals may be necessary.

# **Appendix D**

**Estimating Emissions from Prescribed Fire** 

## **Estimating Emissions for Prescribed Fire**

#### Policy and Guidance Documents

This appendix will address the national policy goals for how to use fire as a management tool while still accomplishing visibility/smoke management goals.

Several documents are currently being written by the Western Regional Air Partnership/Fire Emission Joint Forum that should be helpful in assisting land managers use fire as a management tool. Should you need one of these documents please contact DEC staff or the WRAP website at http://www.wrapair.org/forums/fejf/docs.html.

- Integrated Assessment Update and 2018 Emissions Inventory for Prescribed Fire, Wildfire, and Agricultural Burning. Western Governors Association / Western Regional Air Partnership / Fire Emissions Joint Forum.
- 1996 Fire Emission Inventory Draft Final Report. WGA/WRAP
- Non-burning Alternatives for Vegetation and Fuel Management, November 2002
- WRAP Policy Annual Emission Goals for Fire, DRAFT Prepared by the Annual Emission Goals Task Team for the Fire Emissions Joint Forum of the Western Regional Air Partnership, December 16, 2002
- Policy for Categorizing Fire Emissions, WRAP/FEJF 2001.
- Wildland and Prescribed Fire Public Outreach Materials. EPA 1999.
- Assessing Status of Incorporating Smoke Effects into Fire Planning and Operations. WGA/WRAP. 2002.
- Development of Emissions Inventory Methods for Wildland Fire. EPA 2002.

#### Other documents available:

- Smoke Management Guide for Prescribed and Wildland Fire. National Wildfire Coordination Group. 2001.
- National Assessment of Smoke Management Practices & Techniques. NWCG Workshop Synthesis. 1999.
- EPA's Interim Air Quality Policy on Wildland and Prescribed Fires
- Effects of Fire on Air. USDA Forest Service, 2002.
- Visibility/Regional Haze Requirements/Rules. CFR Title 40, Part 51 §308

#### <u>List of Websites</u>

- ADEC "Open Burning Policy & Guidelines" http://www.state.ak.us/dec/air/ap/permit.htm
- Alaska Dept. Natural Resources: www.dnr.state.ak.us/
- Alaska Interagency Wildland Fire Management Plan, October 1998: www.dnr.state.ak.us/forestry/pdfs/98AIFMP.pdf
- Alaska Zone forecasts: http://www.noaa.gov/wx.html
- Federal Aviation Administration Weather Cameras: http://avcams.faa.gov/
- Alaska Fire Service: <a href="http://fire.ak.blm.gov/">http://fire.ak.blm.gov/</a>
- EPA Air Monitoring data/reports: http://www.epa.gov/air/data/reports.html

- EPA Development of Emissions Inventory Methods for Wildland Fire: http://www.epa.gov/ttn/chief/ap42/ch13/related/c13s01.html
- Fire Emissions Joint Forum (WRAP): <a href="http://www.wrapair.org/forums/fejf/index.html">http://www.wrapair.org/forums/fejf/index.html</a>
- "Forest Health and Safety Project" (Dec 18, 1997): <a href="http://clerk.ci.homer.ak.us/fhsproj.htm">http://clerk.ci.homer.ak.us/fhsproj.htm</a> report containing information about the spruce bark beetle and related forestry topics, developed by the City of Homer and the US Forest Service.
- "Interim Air Quality Policy on Wildland and Prescribed Fires" (May 1998). US EPA www.epa.gov
- "National Assessment of Smoke Management Practices & Techniques" (Dec 1999). NWFCG Fire Use Working Team, c/o US Fish and Wildlife Service, NIFC, 3833 South Development Avenue, Boise ID 83705. (John Core at <a href="mailto:jcore@ibm.net">jcore@ibm.net</a>)
- NOAA significant events, satellite photos: <u>www.osei.noaa.gov/</u>
- RAWS data (archived, all states) www.wrcc.dri.edu/wraws/
- Regional Haze Rules <u>www.epa.gov</u>
- Smoke Management Guide for Prescribed and Wildland fire, 2001 Edition. 226 pp. NWCG web site, an excellent resource: http://www.nwcg.gov/pms/pubs/large.html#SmokeManagement
- US EPA air contacts: <a href="http://www.epa.gov/air/data/contacts.html">http://www.epa.gov/air/data/contacts.html</a>
- US Federal Wildland Fire Policy (Dec 1995) NIFC/NWFCG: www.wilderness.net/nwps/policy/fire\_policy.cfm
- Visibility Info Exchange (multiagency): http://vista.cira.colostate.edu/views/
- Western Regional Air Partnership (WRAP): www.wrapair.org/

#### Models

A number of models are available at <a href="www.frames.gov/tools">www.frames.gov/tools</a>. Some of the models may not be applicable for Alaska. A copy of FOFEM (First Order Fire Effects Model) is available on a CD from DEC. It is very easy to use, but it does not contain emission factors for Alaska ecosystems. However, it does predict fuel consumption and smoke production over time, which will give you an idea of what to expect. When used in combination with reliable weather data and predictions, you can estimate emission production over time and what direction the smoke will move, how much it will accumulate, at what time during the process, estimates of accumulation, etc.

## **Emission Calculations**

EPA's AP-42 (http://www.epa.gov/ttn/chief/ap42/ch13/final/c13s01.pdf) provides emission factors for calculating approximate emissions from prescribed fires. Below is an example of an emission calculation.

## Example problem for carbon monoxide (CO) emissions:

Equation: Emissions (tpy) = Area Burned x Fuel Loading x Emission Factor Area Burned (fuel consumed) = 2700 acres (1093 hectares)

Fuel Loading = 11 tons/acre (25 Mg/kg) (AP-42 Table 13.1-1 Interior Alaska)

Emission factor = 126 g/kg (AP-42 table 13.1-3, CO, conifer, long needle/fire phase)

Emissions = 2700 acres  $\mathbf{x}$  11 tons/acre  $\mathbf{x}$  126 g/kg (to convert from g/kg to lb/ton divide by .5 so, 126 g/kg = 252 lbs/ton)

2700 acres  $\mathbf{x}$  11 tons/acre  $\mathbf{x}$  252 lb/ton = 7,484,400 lbs (divide by 2000 to get tons) = 3742.2 tons per year of CO emitted from this 2700 acre fire

## **Emission Reduction Techniques**

The DEC encourages land managers to use techniques that increase combustion efficiency and reduce the smoldering stage of burning, such as fans (when burning slash), mass ignition, accelerated mop-up, and other methods.

To maximize the effective use of fire within the emission levels allowed, it is necessary to employ improved burning techniques. The science of predicting the amount of emissions has improved within the last few years thanks to research done by the USFS Pacific Northwest Research Station, but more work needs to be done for Alaska-specific conditions.

Computer models allow land managers to analyze proposed burns and prepare burning prescriptions that will produce minimum emissions on each acre to be treated. Various site factors and burning technique scenarios can be tested in the models, and estimates of emissions that each scenario would produce can be calculated. This capability will allow land managers to treat maximum acreage with minimum emission production.

The following smoke management and emission reduction techniques are considered best management practices:

- Reducing the biomass by use of techniques such as yarding or consolidation of unmerchandisable material, multi-product timber sales or public firewood access, when economically feasible. When allowing public firewood access, the public must also be informed of the adverse impact of using green or wet wood as fuel;
- 2. Burning in seasons characterized by meteorological conditions that allow for good smoke dispersion;
- 3. Using mass ignition techniques such as aerial ignition by helicopter to produce high intensity fires with short duration impacts;
- 4. Igniting burns under good-to-excellent ventilation conditions and suspending operations under poor smoke dispersion conditions;
- 5. Considering smoke impacts on activities conducted by local communities and land users;
- 6. Burning only those fuels essential to meet resource management objectives;
- 7. Minimizing duff consumption and smoldering through fuel moisture considerations;
- 8. Burning piles when other burns are not feasible, such as when snow or rain is present;
- Implementing maintenance burning in a periodic rotation mimicking natural fire cycles
  to reduce excessive fuel accumulations and subsequent excessive smoke production
  through smoldering or wildfire; and
- 10. Managing smoke impacts as follows:
  - a. Limiting smoke impacts to roads, highways, and airports to the amounts, frequencies, and durations consistent with any guidance provided by highway and airport personnel;
  - b. Using appropriate signing if smoke will impact any point of public access, i.e. highways, dirt roads, trails, campgrounds, etc.
  - c. Notifying potential impacted sensitive receptors; and
  - d. Determining nighttime impacts and taking appropriate precautions.

# **Appendix E**

**Smoke Management Contingency Plan** 

## **Smoke Management Contingency Plan**

Each Burn Plan submitted to DEC for written approval should contain a contingency plan for actions to be taken if smoke impacts sensitive features in the area. The format is entirely up to the Responsible Authority, but appropriate short-term (less than 24-hour) contingency actions should, among other things, include:

- 1. identification and location of smoke sensitive features;
- 2. smoke sensitive features distance from burn area, potential for problems;
- 3. notifying the affected public of elevated pollutant concentrations;
- 4. list of emergency contact numbers in case of smoke intrusions;
- 5. suggesting actions to be taken by sensitive persons to minimize their exposure (e.g., remain indoors, avoid vigorous activity);
- 6. providing clean-air facilities for sensitive persons or means of evacuation if needed;
- 7. halting ignitions of any new open burning that could impact the same area;
- 8. identification of fuel loading, consumption, and potential rates of emission production over time (so that you can anticipate when the highest emission production will occur).

### **Example text follows** (for guidance purposes, these are not necessarily required items):

"Smoke sensitive areas are primarily the communities of Tok, Chicken, and Northway. Potential smoke related problems include effects on individuals with respiratory problems and reduced visibility for aircraft at airstrips. The potential for smoke related problems are considered minimal due to the distances between these communities and the burn (from 25 to 50 miles away)."

The following measures will be taken to reduce the potential for smoke related problems:

- 1. firing will not be conducted when fog or inversion potential exists; and
- 2. notification will be given to DEC, Alaska State Troopers in Tok, the FAA Flight Services in Northway, the Boundary and Alaskan Ports of Entry, and media contacts.

Table of Fuel loading and consumption information

| Size class<br>(inches dia) | surface fuel<br>tons/acre | %<br>consumption | duff fuel<br>tons/acre | consumption tons/acre |
|----------------------------|---------------------------|------------------|------------------------|-----------------------|
| 0-0.25                     | 0.2                       | 40.0             |                        | 0.08                  |
| 0.25-1.0                   | 0.3                       | 12.5             |                        | 0.04                  |
| 1.00-3.0                   | 0.5                       | 7.5              |                        | 0.04                  |
| >3                         | 3.0                       | 2.5              |                        | 0.07                  |
| duff loading               | (estimate)                | 30.0             | 10                     | 3.0                   |
| TOTAL                      |                           |                  |                        | 3.23                  |

# **Appendix F**

**Alternatives to Burning** 

## **Alternatives to Burning**

The term "alternatives" refers to mechanical, biological or chemical treatment methods of fuel reduction that do not include burning, such as chipping, grinding, logging, and mechanical/hand thinning with removal. The need for using prescribed fire falls into three broad categories: reduction of hazardous fuels, ecological effects, and ecological restoration. In order to be considered a "non-burning alternative" the treatment must mimic at least some effect of a prescribed fire.

Land managers should consider the availability and feasibility of alternatives to burning in lieu of burning. This is particularly true where there is likelihood that burning in or near residential areas may cause an exceedance of the NAAQS, and/or when alternatives are available, feasible, economical, and when the use of the alternative will not cause other unacceptable environmental or human health effects. When alternatives to burning are used, land managers should report this to DEC so that the effort can be tracked as an emission reduction technique.

#### Examples of alternative measures include:

- 1. **Mechanical removal.** This category includes logging, onsite chipping, offsite use of brush or firewood, or treatment of unmerchantable material such that slash burning is not needed.
- 2. Chemical treatments.
- 3. **Land use change.** According to the NWFCG Smoke Management Guide (ii), changing Wildland to another land use category may result in elimination of the need to burn in a prescriptive manner. Conversion of a Wildland site to an urbanized use is the example that they gave (view website at: <a href="http://www.nwcg.gov/pms/pubs/large.html#SmokeManagement">http://www.nwcg.gov/pms/pubs/large.html#SmokeManagement</a>)
- 4. **Reduction of fuel consumed in a prescribed burn.** This is achieved when fuels are at or above the moisture of extinction, and therefore unavailable for combustion. This may not result in a real reduction in emissions, and may significantly increase smoldering. But if it is the intention of the land manager to leave the unburned fuels for biological decomposition (or for other reasons), then this method does qualify as an "alternative." (ii, p. 147).

# **Appendix G**

**Air Quality Monitors** 

## **Air Quality Monitors**

There are several types of air monitors that can be used to assess ambient levels of particulate matter. Ambient monitoring determines when the public is being impacted by smoke and is a tool to help the burn agency and DEC take necessary steps to protect the public.

**FRM** or "Federal Reference Method" is a monitor that has been set up and operated in accordance with the procedures set out in the Code of Federal Regulations (CFR). Site placement is very important in determining whether it is a FRM monitor or not. These monitors are usually manually operated samplers with "paper" filters and a vacuum air flow which requires electrical power. While these monitors do provide official data, it often takes several days to process the filter. This type of monitor setup also includes various types, Hi-Vol (PM10), and R&P PM2.5 Partisol.

**FEM** or "Federal Equivalent Method" monitors are comprised of monitors and procedures which were approved after the FRM procedure was promulgated. Some of these monitors are filter-based, manual samplers and some are continuous samplers, like the "real-time" monitors. The real-time monitors are more costly than the filter-based systems, but they do have continuous read-outs which give concentrations in "real time." Many of these monitors are portable, some are hand-held and operate on battery packs so they do not require electrical sources. This type of monitor includes betagauges, TEOMS, etc.

**SLAMS** or "State and Local Air Monitoring Site" A fixed monitoring site which is part of the federal monitoring network, which are normally used to determine compliance with the national particulate standard. An example would be one of the monitors in Anchorage.

**SPM** or "Special Purpose Monitors" may or may not be FRMs. By virtue of their being SPMs, the data could be used to assist, track, and evaluate a burn without "counting against" the land manager. Land managers should be encouraged to use SPMs to collect data. SPMs are usually used to assess pollutant levels and to determine whether a more long-term monitor is needed. They are usually set-up temporarily. Most monitors have been tested against a FRM unit. The assumption is that the data provide a good approximation of what the ambient particulate levels are. An example of each type of sampler would be the Anderson Hi-Vol manual PM10 sampler (FRM) and R&P PM2.5 Partisol (FRM), the Graseby Beta Gauge and R&P TEOMS (two FEM continuous PM10/2.5 monitors), and the nephelometer (a continuous, special purpose, fine-particulate monitor).

**IMPROVE** or "Interagency Monitoring of Protected Visual Environments." Refers to the monitoring network used to assess air quality in Class I and Class II areas. These units monitor particulates, total carbon, and other components. IMPROVE consists of air quality data from Class I areas that include national parks and wilderness areas where visibility is deemed an important attribute. This monitoring program is an interagency effort with the U.S. Environmental Protection Agency (USEPA) and the U.S. Department of the Interior (USDOI), including the U.S. Forest Service, U.S. Fish and Wildlife Service, and the Bureau of Land Management. The National Park Service (NPS) provides monitoring and maintains the database to determine spatial and temporal trends in visibility in the NPS parks and wilderness areas and determine causes for

visibility degradation. The IMPROVE fine particle network collects PM2.5 and PM10 samples over a twenty four hour period every Monday and Friday using IMPROVE samplers. The network consists of over 110 monitoring sites, located in Class I ("Clean Air") areas, and has been in operation since 3/88. The PM samples are analyzed for PM<sub>2.5</sub> mass and its elemental constituents, organics, ions, light absorption, and PM<sub>10</sub> mass. The data set contains the concentrations, minimum detection limit, error, and data quality flags.

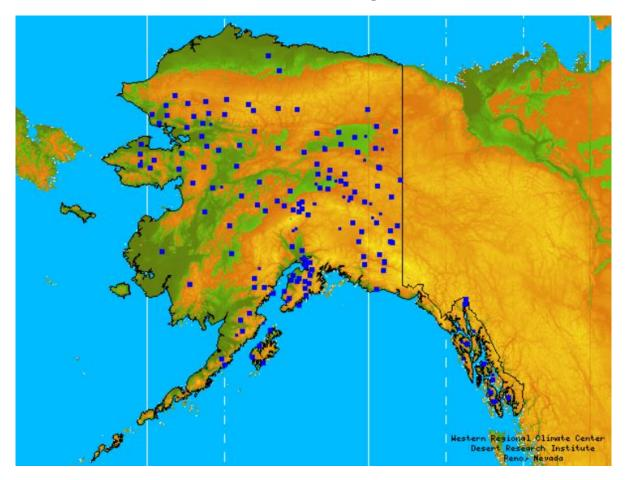
**Visual**: refers to the evaluation of smoke concentration based on visibility. Experienced personnel would be stationed along roadways, in communities, etc. to evaluate visibility impacts due to smoke. For example, visibility of <sup>3</sup>/<sub>4</sub> mile or less can be indicative of very unhealthy air quality due to hazardous PM2.5 concentrations, whereas visibility of 3 to 5 miles indicates concentrations that can be unhealthy for sensitive individuals. This procedure, when done properly, could give somewhat valid information on smoke concentrations in an airshed. A good "rule of thumb" tabulation on this method is located in the Smoke Management Guide for Prescribed and Wildland Fire, 2001 edition, p.31. (www.nwcg.gov)

**Smoke impacts at various receptors**: a certain number of valid complaints from community residents may be evaluated and considered for taking mitigation action on a prescribed burn. Valid complaints from local safety, government, fire department or other authority will be given priority consideration.

# **Appendix H**

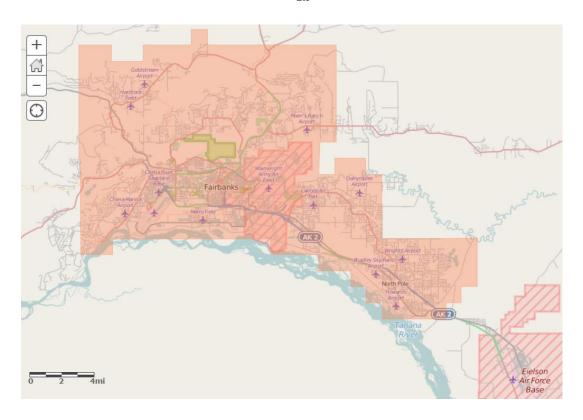
Maps

**Fire Weather Monitoring Stations** 



Archived Remote Automated Weather Station (RAWS) data available at <a href="http://www.wrcc.dri.edu/wraws/">http://www.wrcc.dri.edu/wraws/</a>

# Fairbanks PM<sub>2.5</sub> Nonattainment Area



An online GIS version of this map is accessible from DEC's web map gallery: <a href="http://dec.alaska.gov/das/GIS/apps.htm">http://dec.alaska.gov/das/GIS/apps.htm</a>.

# Alaska's Class I Areas



# Appendix I

**Example Air Quality Advisory** 

# ALASKA DEPARTMENT OF ENVIRONMENTAL CONSERVATION Division of Air Quality AIR QUALITY ADVISORY South Central Alaska #2014-F3 Thursday May 22, 2014

**LOCATION(S) IMPACTED**: South Central Alaska. Fires near Tyonek and Soldotna are impacting air quality over a large portion of south-central Alaska to include the Mat-Su Valley, Anchorage, the western Kenai Peninsula and Kodiak Island. The Mat-Su and Anchorage air quality offices have issued advisories for those areas. This advisory is for the Western Kenai Peninsula. All these advisories are available on the DEC website. <a href="http://dec.alaska.gov/Applications/Air/airtoolsweb/Advisories">http://dec.alaska.gov/Applications/Air/airtoolsweb/Advisories</a>

TIME/DATE OF UPDATE: Thursday May 22, 2014 2:00 PM.

**VALID TIME**: Thursday May 22, 2014 2:00 PM. to Tuesday May 27, 2014 4:00 PM

TIME/DATE OF THE NEXT REPORT: Friday May 23, 2014 4:00 PM

**ADVISORY:** Fires near Tyonek and Soldotna are impacting air quality on the Kenai Peninsula. Smoke from these fires has saturated the air over a large portion of South-central Alaska. Main population areas impacted are Kenai, Nikiski, Soldotna, Ninilchik, Kasilof, Seldovia, and Homer. Although a large area of smoke is over Kodiak Island, concentrations are more diffuse in that area. Conditions are expected to continue through the weekend. Air Quality throughout the area will vary between **GOOD** and **VERY UNHEALTHY** depending on wind patterns and fire behavior.

Be aware that areas immediately downwind of any fire will experience **HAZARDOUS** levels of smoke. Generally, worse conditions occur overnight and during the early morning hours, as the atmosphere cools and brings smoke to the surface. During the day, surface heating will mix smoke and carry it upwards, temporarily improving air quality.

**SMOKE AND PUBLIC IMPACT:** This is an area forecast, and as such is a general forecast for portions of South Central Alaska. Smoke intensity will vary depending on precise location and local wind flow patterns. Smoke concentrations will be such that they could impact public health at times. It is advised that travelers check local weather as smoke conditions may vary considerably from one locality to the next. The most recent weather observations may be found on National Weather Service's homepage at <a href="http://pafc.arh.noaa.gov/obs.php">http://pafc.arh.noaa.gov/obs.php</a>.

In smoke impacted areas, DEC advises people with respiratory or heart disease, the elderly and children should avoid prolonged exertion; everyone else should limit prolonged exertion. See the table below for more guidance on the Air Quality Index categories and Cautionary Statements.

The following table contains the cautionary statements for the Air Quality for Particle Pollution.

| Air Quality<br>Category              | Cautionary Statements   |
|--------------------------------------|---|
| Good                                 | None  |
| Moderate                             | Unusually sensitive people should consider reducing prolonged or heavy exertion.  |
| Unhealthy for<br>Sensitive<br>Groups | People with heart or lung disease, the elderly and children should reduce prolonged or heavy exertion.  |
| Unhealthy                            | People with respiratory or heart disease, the elderly and children should avoid prolonged exertion; everyone else should limit prolonged exertion   |
| Very Unhealthy                       | People with respiratory or heart disease, the elderly and children should avoid any outdoor activity; everyone else should avoid prolonged exertion |
| Hazardous                            | Everyone should avoid any outdoor exertion; people with respiratory or heart disease, the elderly and children should remain indoors                |

When air quality data is unavailable, the following <u>Air Quality Smoke Reference Guide</u> may be used to estimate air quality levels and potential health impacts:

| Visibility   | Air Quality   |
|--|---|
| 10+ miles<br>6 - 9 miles<br>3 - 5 miles<br>1.5 - 2.5 miles<br>0.9 - 1.4 miles<br>0.8 miles or less | Good<br>Moderate<br>Unhealthy for sensitive<br>groups<br>Unhealthy<br>Very Unhealthy<br>Hazardous |
| 0.6 1.11.0 02 10.6   | •   |

**FOR MORE INFORMATION:** For information on this advisory, contact Michael Gravier with the Division of Air Quality at 907-269-7676.

## Criteria to issue an Air Quality Alert

#### 18 AAC 50.245. Air quality episodes and advisories for air pollutants other than PM-2.5.

(a) The department or a local air quality control program may declare an air quality episode and prescribe and publicize curtailment action if the concentration of an air pollutant in the ambient air has reached, or is likely in the immediate future to reach, any of the concentrations established in Table 6 in this subsection.

Table 6.

Concentrations Triggering an Air Quality Episode for Air Pollutants Other Than PM-2.5

| <b>Episode Type</b> | Air Pollutant   | Concentration in micrograms per cubic meter {and in ppm where applicable}   |
|---------------------|---|---|
| Air Alert           | Sulfur dioxide  | 365 (24-hour average)<br>{0.14 ppm}   |
|                     | * PM <sub>2.5</sub>   | 40 (24-hr average)  |
|                     | $PM_{10}$   | 150 (24-hour average)   |
|                     | PM <sub>10</sub> from wood burning (wood smoke control areas) | 92 (24-hour average)  |
|                     | Carbon monoxide   | 10,000 (8-hour average)<br>{8.7 ppm}  |
| Air Warning         | Sulfur dioxide  | 800 (24-hour average)<br>{0.31 ppm}   |
|                     | * PM <sub>2.5</sub>   | 150 (24-hr average)   |
|                     | $PM_{10}$   | 350 (24-hour average)   |
|                     | Carbon monoxide   | 17,000 (8-hour average)<br>{15 ppm}   |
| Air Emergency       | Sulfur dioxide  | 1,600 (24-hour average)<br>{0.61 ppm}   |
|                     | * PM <sub>2.5</sub>   | 250 (24-hr average)   |
|                     | $PM_{10}$   | 420 (24-hour average)   |
|                     | PM <sub>10</sub> from wood burning (wood smoke control areas) | During an air alert, a concentration<br>measured or predicted to exceed 92 (24-<br>hour average), and to continue to increase<br>beyond the concentration that triggered the<br>air alert |
|                     | Carbon monoxide   | 34,000 (8-hour average)<br>{30 ppm}   |

<sup>(</sup>b) The department or a local air quality control program will declare an air quality advisory if, in its judgment, air quality or atmospheric dispersion conditions exist that might threaten public health.

(c) If the department or a local air quality control program declares an air quality advisory under

(b) of this section, the department or a local air quality control program will

- (1) request voluntary emission curtailments from any person issued a permit under this chapter whose stationary source's emissions might impact the area subject to the advisory; and
- (2) publicize actions to be taken to protect public health.
- (d) Nothing in this section alters a local government's powers or obligations under a local air quality control program established under AS 46.14.400 and other local laws, as applicable. (Eff. 1/18/97, Register 141; am 10/1/2004, Register 171; am 2/28/2015, Register 213)
- **18 AAC 50.246.** Air quality episodes and advisories for PM-2.5. (a) The department or a local air quality control program may declare an air quality episode and prescribe and publicize the actions to be taken if the concentrations of PM-2.5 in the ambient air has reached, or is likely in the immediate future to reach, any of the concentrations established in Table 6a in this subsection. The episode thresholds and actions prescribed for any area that has a local air quality plan included in the *State Air Quality Control Plan* adopted by reference in 18 AAC 50.030 must be consistent with the emergency episode provisions included in that plan.

Table 6a Concentrations Triggering an Air Ouality Episode for PM-2.5

| <b>Episode Type</b> | Air Pollutant     | Concentration in micrograms per cubic |
|---------------------|-------------------|---------------------------------------|
|                     |                   | meter                                 |
| Air Alert           | PM <sub>2.5</sub> | 35.5 (24-hour average)                |
| Air Warning         | PM <sub>2.5</sub> | 55.5 (24-hour average)                |
| Air Emergency       | PM <sub>2.5</sub> | 150.5 (24-hour average)               |

- (b) The department or a local air quality control program authorized by the department under AS 46.14.400 will declare a PM-2.5 air quality advisory if, in its judgment, PM-2.5 air quality or atmospheric dispersion conditions exist that might threaten public health.
- (c) If the department or a local air quality control program declares a PM-2.5 air quality advisory under (b) of this section, the department or a local air quality control program will
  - (2) request voluntary emission curtailments from any person issued a permit under this chapter whose stationary source's emissions might impact the area subject to the advisory; and
  - (2) publicize actions to be taken to protect public health.
- (d) Nothing in this section alters a local government's powers or obligations under a local air quality control program established under AS 46.14.400 and other local laws, as applicable. (Eff. 2/28/2015, Register 213)

# **Appendix K**

References

## References

- i. Idaho/Montana smoke management operating guide/SMP
- ii. EPA Interim Air Quality Policy on Wildland and Prescribed Fires
- iii. Washington State Smoke Management Plan
- iv. Regional Haze Rules, 40 CFR Part 51, 1999.
- v. "Elements of a smoke management program," Colleen Campbell. Dec 31, 1997.
- vi. NWFCG Wildland Fire Policy 1998.
- vii. Alaska Wildland Fire Management Plan 1998.
- viii. Policy for categorizing fire emissions. [online]. 2001. Natural Background Task Team, Fire Emissions Joint Forum, Western Regional Air Partnership. Available: URL [2001, Nov.].
- ix. National Wildfire Coordinating Group. 1996. Glossary of Wildland fire terminology. PMS 205. Boise, ID: National Wildfire Coordinating Group, National Interagency Fire Center. 162pp.
- x. USDI and USDA Forest Service. 1998. Wildland and prescribed fire management policy-implementation procedures reference guide. National Interagency Fire Center, Boise, ID. 81pp.
- xi. WRAP Charter, Purpose, p.1.
- xii. Smoke Management Guide for Prescribed and Wildland Fire, 2001 Edition. National Wildfire Coordinating Group, Fire Use Working Team. 226pp.